



SedDARE-IB: An open access repository of sediment data for Iberia and its continental margins

Montserrat Torne ⁽¹⁾, Tiago M. Alves ⁽²⁾, Ivone Jiménez-Munt ⁽¹⁾, Joao Carvalho ⁽³⁾, Conxi Ayala ⁽¹⁾, Elsa C. Ramalho ⁽³⁾, Angela M. Gómez ⁽¹⁾, Hugo Matias ⁽⁴⁾, Hanneke Heida ⁽¹⁾, Abraham Balaguera ⁽¹⁾, José Luis García-Lobón ⁽⁵⁾, and Jaume Vergés ⁽¹⁾

¹Geosciences Barcelona, GEO3BCN, CSIC, c/ Lluís Solé i Sabarís, s/n, 08028, Barcelona, Spain.

² 3D Seismic Lab, School of Earth and Environmental Sciences, Cardiff University, Main Building, Park Place, Cardiff, CF10 3AT, United Kingdom 3

³ Laboratório Nacional de Energía e Geología (LNEG), Estrada da Portela-Zambujal, apartado 7586,

10 2610-999 Amadora, Portugal

⁴ CoLAB NET4CO2, Rua Júlio de Matos 828, 4200-355 Porto, Portugal

⁵ Instituto Geológico y Minero de España, IGME, CSIC, c/ Rio Rosas 23, 28003, Madrid, Spain.

Correspondence to: Montserrat Torne (mtorne@geo3bcn.csic.es)

15



Abstract

Sediments provide valuable information for geologists and geophysicists whenever they strive to understand, and reproduce, the geological evolution, lithology, rock properties, seismic response, and

- 20 geohazards of a region. The analysis of sedimentary sequences is thus useful to the interpretation of depositional environments, sea-level change, climate change, and to a recognition of the sediments' source areas, amongst other aspects. By integrating sedimentary data in geophysical modelling, such interpretations are improved in terms of their accuracy and reliability. To help our further understanding of Iberia's geological evolution, geological resources and geohazards, this work presents to the scientific
- 25 community the SedDARE-IB data repository. This repository includes available data of the depth to the Base Cenozoic and Top Paleozoic stratigraphic markers for the Iberian Peninsula and surrounding Western Atlantic and Mediterranean Neogene basins, or to the acoustic basement as interpreted for the Valencia Trough and Alboran Mediterranean basins. As an example of the broad applicability of the data included in SedDARE-IB, we investigate how sediment thickness affects the depth to the 150°C isotherm
- 30 at specific basins, as commonly used in geothermal exploration. The calculated trend suggests that, given constant measured surface heat flow and thermal conductivity, the 150°C isotherm becomes shallower as a function of sediment thickness, until a critical threshold value is reached for the latter.

SedDARE-IB database has been built thanks to a Portuguese-Spanish collaboration promoting open data exchange among institutions and research groups. SedDARE-IB is freely available at

35 <u>https://doi.org/10.20350/digitalCSIC/16277</u> (Torne et al., 2024) bringing opportunities to the scientific, industrial, and educational communities for diverse applications.



1. Introduction

- 40 Sediments are crucial in our understanding of the geological evolution, lithology, rock properties, subsurface structure, georesources and geohazards affecting particular basins and regions. By analyzing strata and their architecture, geologists can decipher past environmental conditions, changes in the sea level, climate variability and the nature of the rocks sourcing them, amongst other factors. Their thickness is often indicative of the presence of important resources such as oil, gas or minerals. Also, sedimentary
- 45 rocks encompass a wide range of lithologies with distinct physical and mechanical properties, whose detailed knowledge is essential in geophysical models. Incorporating sedimentary data in geophysical modelling enhances the accuracy and reliability of subsurface models for subsequent resource exploration. In addition, sediments can contribute to the triggering of multiple geohazards, e.g. landslides, soil liquefaction and local seismicity, which they may amplify. By studying properties such as cohesion, shear
- 50 strength and degree of compaction in sediments, one can assess potential geohazards in a region and develop proper mitigation strategies.

Sediment data curation is instrumental for scientific research and holds cultural significance, offering glimpses into human history and the development of morphotectonic landscapes over time. Overall, sediment data curation is integral for advancing knowledge, sustainable resource management,

- 55 environmental protection, and making informed decisions in diverse scientific, economic and social fields. To facilitate our understanding of Iberia's geology, resources and hazards, this work presents SedDARE-IB as a comprehensive repository of: a) depth to the base of the Cenozoic strata deposited in both extensional and compressional basins, and b) the top of the Paleozoic units for the majority of sedimentary basins spanning the onshore and offshore of Iberia. SedDARE-IB includes sedimentary data on onshore
- 60 basins as varied as the foreland basins of the Pyrenean-Cantabrian Orogen (Ebro and Duero basins) and Betic Cordillera (Guadalquivir Basin), the Tagus Basin and the Lusitanian and Lower Tagus basins, and many other small basins whose location is shown in Figs. 1b and 2. Offshore, SedDARE-IB comprises data from the Atlantic Margin (Alentejo, Peniche, Northern Lusitanian Basin and deep offshore depocentres), the Gulf of Cadiz region (Algarve Basin and its surroundings) and the base of the Cenozoic
- 65 marker for the Western Mediterranean Neogene basins, e.g., Valencia Trough and Alboran Basin, also comprising the acoustic basement for the rest of the Western Mediterranean region (see Figs. 1b and 2 for location).

As an example of the applicability of the SedDARE-IB data we analyze the depth of the 150°C isotherm for different surface heat-flow density values. Sediments play a crucial role in geothermal energy

70 assessments as they serve as a natural insulating layer, regulating heat transfer between the subsurface

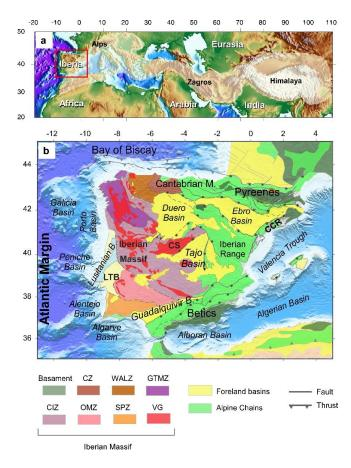




and Earth's surface. Hence, we examine in this work how sediment thickness influences subsurface temperature. SedDARE-IB can be used in geothermal studies as sediments influences heat conduction, reservoir evaluation, temperature distribution, drilling considerations, thermal conductivity, heat flow modeling, resource assessment, and environmental impact assessments. Understanding sediment

75 thickness is therefore essential for an effective planning, development and use of geothermal energy resources.

Data included in SedDARE-IB are listed in Table S1, together with the main sources of information from which the data have been gathered, the geological areas covered, and the main references related to the data sets.



80

Figure 1 (a) Elevation map of the Alpine-Himalayan Orogenic Belt as shown by the shaded area. Red square highlights the location of the Iberian Peninsula and surrounding margins. (b) Simplified geological map of the Iberian Peninsula. Iberian Massif abbreviations: CZ: Cantabrian Zone, CIZ: Central Iberian





 Zone; GTMZ: Galicia-Tras-Os-Montes Zone, OMZ: Ossa Morena Zone; SPZ: South Portuguese Zone;
 VG: Variscan Granitoids, WALZ: Western-Asturian-Leonese Zone. Other abbreviations: Cantabrian M.: Cantabrian Mountains, CCR: Catalan Coastal Ranges, CS: Central System, Guadalquivir B.: Guadalquivir Basin, LTB: Lower Tagus Basin. Adapted from Torne et al. (2015, 2023).

2. Geological outline of the Iberian Peninsula and its adjacent continental margins.

2.1 The Iberian plate during the Alpine Wilson Cycle

- 90 The Iberian Plate, presently attached to Europe along the Pyrenean orogenic system, constitutes the westernmost segment of the 12,000 km long Alpine–Himalayan Orogenic Belt, which was shaped as a result of the Late Cretaceous–Cenozoic closure of the different branches of the Tethys Ocean. Such a process resulted in the continental collision of Africa, Arabia and India with Eurasia (e.g., Dercourt et al. 1986; and many others). During the Variscan Orogenic Cycle, the relatively small Iberian Plate was
- 95 located in a hinge region between Pangea and Gondwana, with its northern and southern boundaries marked by large transfer faults currently the Pyrenees and Betic orogenic systems. In spite of having been relatively bound by the larger Africa and Eurasian plates, the Iberian Plate evolved independently for hundreds of millions of years, a character that shaped its fairly complex Variscan and Alpine systems of basins and mountain chains. Comprehensive data on Iberia's Variscan evolution are given in Friend

100 and Dabrio (1996), Gibbons & Moreno (2002), Vera et al. (2004) and Quesada & Oliveira (2019).

Permian and Triassic continental rifting in the proto-Atlantic domain culminated with the opening of the Central Atlantic Ocean south of Iberia, with subsequent transtensional motion of Africa and opening of the Ligurian-Tethys at c. 156 Ma (Late Jurassic - Vergés and Fernàndez, 2006). This Jurassic oceanized lithosphere shaped the boundaries of Iberia by developing the rift-related Algarve, Prebetic and Subbetic

- 105 basins to the south, and also the Catalan basin to the east. Such basins were later included as part of the Betic and Catalan Coastal Ranges orogenic systems. The northern propagation of the southern North Atlantic at about 118 Ma (Early Cretaceous) occurred along the Iberian Atlantic margin and led to the formation of large rift-related basins of Permo–Triassic and Jurassic–Lower Cretaceous age. Such basins were developed along the Iberian Atlantic margin and form the Alentejo, Lusitanian, Peniche, Porto,
- 110 Galicia Bank basins (Fig. 1).

The opening of the Central and Southern North Atlantic segments initiated the fairly synchronous eastwards drift of both Africa and Iberia with respect to Eurasia along the inherited Variscan northern boundary of Iberia, a phenomenon that started in the Early Cretaceous and ended in the late Santonian time at around 83.5 Ma (Macchiavelli et al., 2017). The salt-related, transtensional Basque-Cantabrian





115 basin mostly evolved during this time (Cámara, 2017), together with the Organyà (Casini et al., 2023) and the North Pyrenees basins (Ford and Vergés, 2021).

North-south convergence between Africa and Eurasia started at 83.5 Ma and is still active at present. Africa-Eurasia convergence resulted in significant deformation within Iberia, and affected the previous Iberian Mesozoic rift-related basins. Along the northern margin of Iberia, the Pyrenees Range emerged

- 120 because of continental collision and limited northward subduction. In the southern margin of Iberia a more complex region involving the Betics and Rif mountain ranges, the Alboran Sea, and the Gulf of Cadiz formed the subduction-related Betic-Rif orogenic system. The interior of Iberia was also shortened, mostly along relatively weak intra-continental regions associated with Mesozoic rifting. This triggered tectonic inversion in the E-W Basque-Cantabrian Basin, the NW-SE Iberian and Altomira
- 125 ranges, the NE-SE Central System and the NE-SW Catalan Coastal Ranges (Muñoz-Martín and De Vicente, 1998; Vergés and Fernàndez, 2006; Casas-Sainz and Faccenna, 2001). All these inversion-related fold-and-thrust systems are linked at their respective connection zones where distinct fold trends coexist. The smooth variations in structural trends among compressive fold-and-thrust belts, as illustrated in the Iberia Geological Map at the 1:1,000,000 scale (Rodríguez-Fernández et al., 2015), suggest their
- 130 simultaneous occurrence, at least to some extent (Anadón and Roca, 1996; Casas-Sainz and Faccenna, 2001; Vergés and Fernàndez, 2006). In such a regional context, the western margin of Iberia along Portugal also shows mild inversion tectonics, which becomes more significant towards the south (e.g., Alves et al. 2003; Zitellini et al. 2004; Terrinha et al, 2009; Ramos et al., 2016; Cunha et al., 2019; Alves, 2024).

135 2.2 Iberia mainland

In mainland Iberia, the SedDARE-IB data were organized in six (6) major areas: a) the Pyrenees and Ebro Basin (PE), b) the Duero and the Basque-Cantabrian basins (DB), c) the Iberian Range and the Tagus and Almazán basins (ITA), d) the Guadalquivir Basin and the External Betics (GB), and the Lower Tagus Cenozoic Basin (LTCB) (Fig. 2). For the Top Paleozoic marker, the Ebro Basin domain and Tagus and

140 Almazán basins area have been expanded to the Southern Pyrenees and the Iberian Range, respectively. (Fig. 2). Figures 3 and 4 show the location of the points and seismic profiles included in the database, while Figs. 5 and 6 are an example of the grids generated from the database.





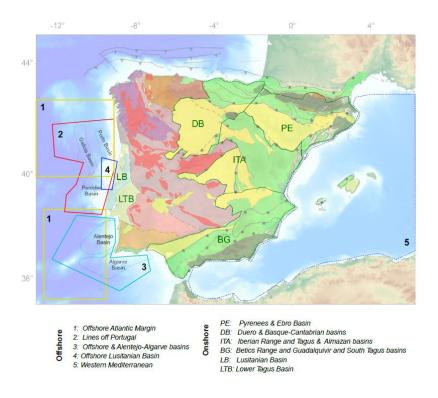


Figure 2 Simplified geological map showing location of the data sets listed in Table S1. Modified fromTorne et al. (2015).

2.2.1 Ebro Basin (EB)

The Ebro Basin, spanning approximately 85,500 km², is limited by the Pyrenees and the Basque-Cantabrian Fold Belt to the north. The basin represents the latest evolution stage of the long-lived evolution of the Southern Pyrenean foreland basin, which has lasted from the latest Cretaceous until the

- 150 present day. The Ebro Basin displays an irregular geometry in map view since it is also limited by the Catalan Coastal Ranges to the SE and the Iberian Range to the SW. The basin records a long-lasting evolution; was first originated as the Pyrenean foreland basin, and was later filled with shallow- to deep-marine deposits along a tectonic trough that was subparallel to the southern front of the Pyrenees (Puigdefàbregas et al., 1992). The basin changed to an endorheic system at approximately 36 Ma as the
- 155 Western Pyrenees marine gateway was closed (Costa et al., 2010). Alluvial, fluvial, and lacustrine depositional systems prevailed until the middle to upper Miocene (García-Castellanos et al., 2003).





The Ebro Basin remained endorheic for about 27 million of years until the Oligo-Miocene opening of the Western Mediterranean basins. This opening triggered the formation of a Mediterranean river system, leading to the capture of its drainage network (Lewis et al., 2000). It also caused significant denudation;

160 an area of 25,000 to 45,000 km² was eroded at a rate of 47-80 mm/kyr, a phenomenon that resulted in the subsequent isostatic rebound of the basin by up to 630 m (García-Castellanos and Larrasoaña, 2015). The depositional record of this erosion is found in the Castellón Group of the Valencia Trough (Martínez Del Olmo, 1996; Arche et al., 2010).

2.2.2 Duero and the Basque-Cantabrian basins (CD)

- 165 The Duero Basin, with an area of approximately 98,500 km², is bounded by several mountain ranges and is one of the highest Alpine intra-mountain basins in Europe (Casas-Sainz and De Vicente, 2009) (Fig. 1B). Its average altitude is in excess of 800 metres. It contains a thicker sedimentary infill in its northern sector, associated with the Alpine fronts of the inverted Basque-Cantabrian Basin and the Alpine reactivation of the Variscan Cantabrian Range. This fill gradually thins outs towards the southern and
- 170 western boundaries of the basin, on Variscan basement rocks (Civis and Vera, 2004; Herrero et al., 2004; Quesada et al., 2019). Sediment infill above Mesozoic deposits varies across different geological epochs, with changing thicknesses and areal extents. Notably, the youngest sedimentary infill in the basin correlates to the top of the fluvial–lacustrine carbonates of the Páramo Formation, which are dated to about 9.6 Ma (Krijgsman et al., 1996; Cunha et al., 2019). The opening of the Duero Basin to the Atlantic
- 175 Ocean occurred in late Pliocene to Pleistocene times, with further incision occurring later. The exact timing of this opening is still debated, with some suggesting it occurred around 1.1–1.9 Ma, while others propose it might have happened earlier, in the middle Tortonian. Regardless of its age, the opening of the Duero Basin to the Atlantic Ocean marked a significant reorganization of fluvial networks within it (Antón et al., 2012, 2019; Silva et al., 2016; Struth et al., 2019 and 2021).

180 2.2.3 Tagus and Almazán basins (TAB)

The Tagus Basin, located in the center of the Iberian Peninsula and covering approximately 20,000 km², is bordered by the Central System to the north, the Iberian System to the east, and the western sector of the Montes de Toledo to the south. It comprises two distinct sub-basins: the intra-mountainous Madrid Basin and the Loranca (also known as the Intermediate Depression), which comprises a piggy-back

185 depocenter in the eastern part of the Tagus Basin. These basins were individualized due to tectonic uplift of the Sierra de Altomira during the late Paleogene, and their Cenozoic evolution was influenced by tectonics and climate change (Alonso-Zarza et al., 2004). Sediments in the Tagus Basin consist of





Paleogene shales, gypsum, conglomerates and limestones predominantly formed in alluvial fan systems alongside evaporitic lakes and lacustrine marls. Miocene sediments comprise alluvial fan and lacustrine

190 facies, which are capped by lacustrine limestones and Pliocene detrital sediments. The Intermediate Depression is a narrow depocentre located to the east of the Madrid Basin, and contains Upper Cretaceous shales and gypsum, younger alluvial and lacustrine fan intervals, fluvial and floodplain sediments, and Pliocene lacustrine sands and limestones (Paramo limestones) alongside other detrital materials (Alonso-Zarza et al., 2004; De Vicente et al., 2004).

195 2.2.4 Lower Tagus Basin (LTB)

The Lower Tagus Basin is surrounded by Mesozoic sediments of the Lusitanian Basin to the west and pre-Mesozoic igneous and metamorphic rocks to the east. The basin is exclusively Cenozoic in age and sits on Cretaceous strata in its southern part, Middle Jurassic units in its northern part, and Paleozoic rocks in its eastern part. Paleogene continental strata, 200-400 m thick, accumulated first in the basin during the

- 200 Late Eocene and Oligocene in response to NNE-SSW convergence of Iberia and Africa (Carvalho, 1995; Cabral et al., 2003). Miocene tectonics overprinted the Paleogene structures, with the LTB evolving as a compressive foredeep basin related to tectonic inversion of the Lusitanian Basin under NW-SE compression. Miocene strata, exceeding 800 m in local depocenters near Lisbon (Cabral et al., 2003), include sandstones, clays and limestones deposited in shallow marine, mixed lagoonal, shallow water and
- 205 continental environments (Pais et al., 2012). Tectonic subsidence in the basin slowed down during the Pliocene, as marked by the deposition of about 300 m of fluvial sediments, mainly sands and clayey or silty sands. Tectonic uplift predominated after the Early Pleistocene, while sands and clays topped by levels of pebbles are typically found in Pleistocene strata. These are overlain by Holocene alluvium deposited by the Tagus River. Tectonic compression continues to the present day, with maximum
- 210 horizontal compressive stress trending NW-SE to WNW-ESE (e.g. Ribeiro et al., 1996; Borges et al., 2001).

2.2.5 Guadalquivir Basin (GB)

The Guadalquivir Basin, located in the southern part of the Iberian Peninsula and spanning c. 57,000 km², is a foreland basin bounded to the north by the Iberian Massif and to the south by the Betic Cordillera, which continues into the Rif Chain of northern Africa. Similarly, to the westernmost part of the Betics, it was influenced by post-Cretaceous tectonic movements between Africa and Eurasia. Studies suggest significant N-S convergence to have affected the Guadalquivir Basin from mid-Oligocene to the late Miocene, followed by WNW-directed oblique convergence until the present day (Macchiavelli et al.,





2017). The basin comprises six (6) Miocene seismic-stratigraphic sequences that are overlain by PlioceneQuaternary strata that record westward sediment progradation along the basin axis (Berástegui et al., 1998). The southern border of the basin comprises several salt diapirs, with Triassic evaporates in their core, that were tectonically compressed during the Cenozoic. They form multiple frontal imbricate wedges. Tectonic activity, including normal faulting at basement level, occurred during early to middle Serravallian times. The basin primarily originated through orogenic wedge accretion along its active southern margin, with flexural subsidence propagating towards the foreland basin per se (García-Castellanos et al., 2002). Readers are directed to the work of Civis et al. (2004) and Barnolas et al. (2019) for further detail on the basin's sedimentary infill and evolution

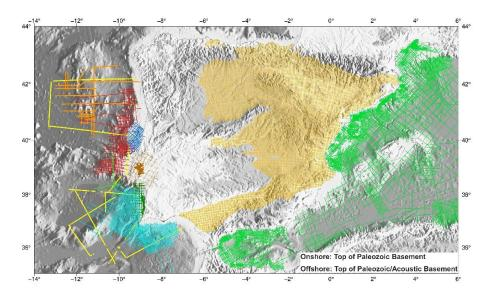


Figure 3 Offshore: Location of seismic profiles used to interpret and gather data for the Top Paleozoic

230 marker, or Acoustic Basement marker for most of the Western Mediterranean region. Base Cenozoic marker. Onshore: location of x,y,z data obtained from available seismic, log data and geological information

2.3 Iberian offshore basins

2.3.1 West Atlantic Margin





- 235 The West Iberian Margin is, essentially, a divergent margin reactivated tectonically since the end of the Cretaceous. It witnessed continental rifting from the Late Triassic to the Early Cretaceous. Diachronous continental breakup along this margin occurred over a period spanning from the latest Jurassic to the Albian/Cenomaniann (Alves and Cunha, 2018). Breakup propagated from southwest to north Iberia, extending towards the Bay of Biscay (Grevemeyer et al., 2022). Two main episodes of magmatism are
- 240 recorded during this process: the first around 200 Ma (Hettangian) associated with the Central Atlantic Magmatic Province (CAMP), and the second during the Valanginian period at 135-130 Ma (Martins et al., 2008).

Post-rift magmatism occurred after 80 Ma (Campanian) and was predominantly alkaline. It is recorded onshore by sub-volcanic complexes near Sintra, Sines, and Monchique, with volcanic complexes also

245 present near Lisbon and offshore Algarve (Terrinha et al., 2009). Also, onshore, Lower Cretaceous magmatism has been dated as spanning 94 to 69 Ma in Portugal, and occurring at c. 79 Ma in northeast Spain (Ubide et al., 2014).

At present, the continental slope of Iberia dips abruptly to the west in its northwest part but is gentler in its central and southwest parts due to the accumulation of thick Cretaceous-Cenozoic strata (Alves et al.,

- 250 2009). Late Cretaceous-Cenozoic exhumation and erosion are evident, particularly on the proximal part of the slope (Terrinha et al., 2002; Pereira et al., 2013; Alves, 2024). The Estremadura Spur, separating southwest Iberia from its northwest part, has experienced significant post-rift tectonics and magmatism (Miranda et al., 2009), associated with compressional tectonics and tectonic inversion (Ribeiro et al., 1990) (Fig. 1).
- 255 In summary, the West Atlantic Margin features a relatively narrow, westerly-tilted continental shelf, with major rivers contributing sediment north of 41°N. Sediment accumulation is significant in estuaries south of this latitude (Dias and Nittrouer, 1984). During sea-level lowstands, sediment bypass the shallower zones of the margin through large submarine canyons, leading to reduced terrigenous sediment contribution to the outer shelf region (Dias and Nittrouer, 1984, Dias et al., 2002). Sediment composition
- 260 on the shelf varies with depth, from fine micaceous sand at shallow depths to biogenic carbonate at greater depths (Dias and Nittrouer, 1984). The shelf edge comprises rocky outcrops and fine-grained sediment, resembling the gentler Alentejo continental margin (Drago et al., 2000). The continental slope is narrow and steep, bounded by north- to north-northeast-trending faults (Mougenot, 1989), except for the wider and structurally deformed Estremadura Spur. The continental rise is relatively wide, featuring multiple
- 265 seamounts and prominent fault-bounded depressions between seamounts where sediment transported by submarine canyons is accumulated (Mougenot, 1989; Alves et al., 2003).



2.3.2 Alentejo Basin

The offshore Alentejo region is characterized by its broad continental shelf, which blends with a gentle continental slope ($\sim 0.5^{\circ}$) due to thick Cenozoic sediment deposition west of 10°W (Mougenot, 1988).

- 270 Steeper gradients (>2°) occur near seamounts in areas of localized deformation (Coppier and Mougenot, 1982, Mougenot, 1988; Alves et al., 2003). Alves et al. (2003) recognized three main types of Cenozoic deposits on the Alentejo Margin: shelf-related, turbidite, and contourite/canyon-fill. A wide range of sedimentary deposits, from deep marine turbidites to fluvial/deltaic sequences (Shanmugam and Moiola, 1988) has been identified on seismic data crossing the continental slope of Alentejo. However, dredge
- 275 samples near the shelf break contain shallow marine to shelf-break limestones rich in foraminifera (Mougenot et al., 1989). Deep-marine deposits, including mass-flow and channel-fill deposits, are common in more distal parts of the margin, while shallow-marine breccias are common on the continental slope (Mougenot et al., 1989, Coppier and Mougenot, 1982).

The Alentejo Basin, structured during the Upper Jurassic, is delimited by the Setúbal and São Vicente 280 canyons. Limited exploratory drilling has revealed Hettangian-Triassic evaporites, suggesting the Alentejo Basin to constitute the southern continuation of the Lusitanian Basin (Mougenot, 1989). Extensive Late Cretaceous magmatic activity led to the emplacement of the Sines and underwater Côvo igneous complexes (Neres et al., 2023) when crustal extension shifted to compression tectonics, reactivating crustal faults (Alves, 2024). Several compressional pulses with different directions affected

the region, driven by interactions between Iberia, the Nubia microplate, and the larger European and African tectonic plates (e.g., Juarez et al. 1998; Rosenbaum, 2002; Vissers and Meijer, 2012).

2.3.3 Algarve Basin

The Algarve Basin, located in southwest Iberia, originated during Mesozoic rifting due to the Neo-Tethys opening; it later experienced tectonic inversion during the Alpine orogeny (Terrinha et al., 2019). This

- 290 basin trends E-W and extends for about 150 km, reaching a maximum width of 25 km in its onshore portion and about 100 km offshore. Bounded by Carboniferous basement rocks to the north and the Guadalquivir Bank to the south, crustal extension was accommodated by N-S and NE-SW structures in the westernmost part of the basin and ENE-WSW to E-W structures in the central and eastern parts. N-S to NW-SE striking faults bound main grabens and half-grabens (Terrinha et al., 2019; 2022). Five main
- 295 extensional episodes occurred from Late Triassic to Cenomanian times and were interspersed with transient compressive events that resulted in depositional hiatuses throughout the basin.





Paleozoic rocks below the Algarve Basin consist of low-grade metamorphic rocks (shales and graywackes) part of the Baixo Alentejo Flysch Group. In the basin per se, the oldest deposits are Lower Triassic in age (red mudstones) overlain by conglomerates and red clays of the "Silves sandstones"

- 300 (Palain, 1976). Mesozoic sedimentation followed and is characterized by alternations of carbonate and siliciclastic facies, indicating shallow marine to continental environments. Tectonic inversion, occurring in the Algarve Basin since the Late Cretaceous, resulted from oblique convergence between northwest Africa and Iberia, causing important depositional hiatuses and unconformities. Offshore, the oldest Cenozoic deposits are Paleocene to Oligocene in age and lie unconformably over folded Lower
- 305 Cretaceous strata (Terrinha, 1998; Lopes et al., 2006; Roque, 2007, Matias, 2007)

Neogene strata overlay folded and thrusted older units, suggesting that tectonic inversion occurred predominantly after the Cenomanian and lasted until the late Oligocene-Aquitanian. Present-day compression is NW-SE oriented, driven by oblique collision between northwest Africa and southwest Eurasia (Ribeiro et al., 1996).

310 Figures 3 and 4 show the location of the points and seismic profiles included in the database, while Figs. 5 and 6 are an example of the grids generated from the database.

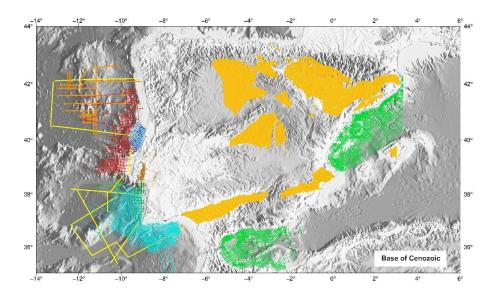






Figure 4 Offshore: Location of seismic profiles used to interpret and gather data on the Base Cenozoic marker. Onshore: location of x,y,z data obtained from available seismic, well log data and geological
information. Main references from which data have been gathered are shown in Table S1. Additional references can also be found throughout the text.

3. Technical aspects of the data

3.1 Iberia mainland

- The compilation of the Top Paleozoic and Base Cenozoic stratigraphic markers for the Spanish sedimentary basins has been carried out by the Instituto Geológico y Minero de España (IGME), complemented with a significant number of subsurface information from the Hydrocarbons Service of the former Ministry of Industry, Tourism, and Commerce (ATH), as well as studies from Empresa Nacional de Residuos Radioactivos SA (ENRESA), Universities, Associations, Working Groups, and Research and Development projects stemming from the ALGECO2 project (García-Lobón, 2010a). The objective of
- the project was the selection and characterization of areas and structures favorable for CO₂ storage of in Spain. Location of data points and seismic profiles included in the database are shown in Figs. 3 and 4.

For that purpose, the analysis and geoscientific information included a review of about 50,000 km of seismic lines and 400 exploration wells, in addition to the available regional cross-sections and subsurface maps largely derived from historical petroleum exploration. For further details on the digital geological

330 reference mapping, data from oil wells, seismic data, reference surfaces, and other information, the reader is referred to the work of García-Lobón et al. (2010a) and references therein.

3.1.1 Ebro Basin

Data on the Ebro Basin was extracted mainly from regional and geological studies at various scales, including the MAGNA Projects, and from geological maps at a 1:400,000 and 1:50,000 scale.

- 335 Additionally, geophysical information and deep drilling data were considered together with information gathered in the "Documents on the Subsurface Geology of Spain (IGME 1992)" (7 documents) and the Subsurface Geology of Spain (ITGE). IGME's geophysical Information, all drilling documentation (Composite and Master logs) from hydrocarbon exploration in the Technical Archive of the Ministry of Industry (which contains information of mining boreholes with depths up to 2500 m and oil boreholes
- 340 with depths up to c. 5400 m), as well as the deepest boreholes from the Database of the Ebro Hydrographic Confederation, with depths up to 1658 m, which were re-analyzed in this work. In addition, over forty PhD and MSc-level theses, along with more than a hundred research articles were re-examined, with





particular focus on those completing regional structural analyses and geological cross-sections. This approach was especially relevant in regions with limited well data such as the shoulder areas of the Ebro

345 Basin. Other data sources such as the databases of CHE (Ebro Hidrogaphycal Confederation), Gessal, Repsol, Enresa, Union Texas, etc., were also consulted, providing relevant data for updating previous published maps. Subsequently, the interpretation of seismic lines and wells, in accordance with these cross-sections, led to the generation of maps of the depth contours (isobaths) presented in this study.

As pointed out by García-Lobón et al. (2010b), the isobath map of the Base Cenozoic stratigraphic marker is not consistently defined du to discrepancies arising from both multiple unconformities in syntectonic depositional sequences and potential blind thrusts along the boundaries of the basin. These makes difficult the correlation between subsurface and surface outcrops. For a complete list of references and technical details, the reader is referred to the work of García-Lobón et al., 2010b.

3.1.2 Duero and Basque-Cantabrian basins

- 355 Isobath maps for these two basins were compiled based on information from 239 hydrocarbon exploration wells reaching depths between 500 m and >2500 m. The available borehole data allowed the identification of multiple stratigraphic tops in the Mesozoic sequence. Additionally, reference points from regional cross-sections and isobath data from previous work were used to create differing isobath maps. Using these same data sets, contour lines were generated and later edited to test the presence (and effect) of
- 360 multiple geological structures based on the existing geological and structural data for the Basque-Cantabrian and Duero Basins. This process allowed the creation of isobath maps for the Base Cenozoic base and Top Paleozoic markers, adjusting them to main faults and structures identified in regional geological maps. For the eastern and northeastern part of the Duero Basin, the calculated isobaths include subsurface information from oil exploration wells. For a complete reference list and additional technical 365 details, the reader is referred to García-Lobón et al. (2010c).

3.1.3 Tagus-Almazán basins

For the creation of isobath maps in the Iberian Chain and the Tagus and Almazán Basins, two different approaches were developed based on the available data on these two Tertiary basins, their reliability, and distribution. Thus, data presented in this study for these areas were mainly constrained by geological

370 cross-sections, as there was a scarcity of subsurface data and from available reflection seismic crosssections and borehole information. An effort was made to ensure the consistency of all final products at the regional scale considered in this work.





Geological cross-sections were primarily sourced from pre-existing or new cross-sections, with the latter predominantly derived from boreholes and pre-existing isobath maps. Where there was a scarcity of data

375 and structural information, i.e. in the Iberian Range, an effort was made to increase data density from surface cartography, boreholes and regional cross-sections. For a complete reference list and additional technical details, the reader is referred to (García-Lobón et al., 2010d).

3.1.4 Guadalquivir Basin

Stratigraphic information from the Guadalquivir Basin was gathered after re-assessing of surface and subsurface exploration data. Primary sources of this information were reports and databases from the IGME. This dataset was further enriched by substantial subsurface documents and data acquired from the Hydrocarbons Service of the former Ministry of Industry, Tourism, and Commerce, together with contributions from various public entities, universities, associations, and working groups participating in research and development projects, including the ALGECO2 project (García-Lobón, 2010a).

385

In addition to these data, regional geological cross-sections were compiled using the available geological maps and subsurface data, particularly those where seismic profiles and boreholes exist. Notably, the Guadalquivir Basin has limitations in terms of seismic grid coverage and borehole control, particularly when one considers the stratigraphic markers of interest to this work. Consequently, the accuracy of these

390 isobath maps is variable across different locations. For a complete reference list and additional technical details, the reader is led to García-Lobón et al. (2010e).

3.1.5 Lower Tagus Basin

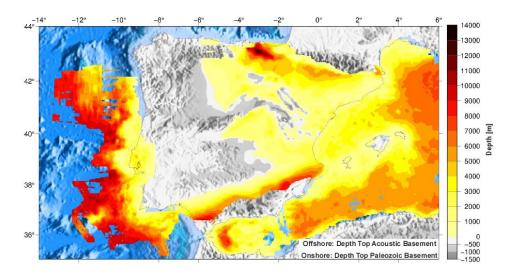
The depth to the Base Cenozoic marker in this area was obtained using seismic reflection data calibrated by exploration boreholes, by modeling land gravimetric data, and via geological outcrop data. Seismic

- 395 reflection data comprise legacy surveys acquired with distinct geometries and sources for the oil industry from the mid 50's until 1982. These surveys were reprocessed and reinterpreted in Carvalho et al. (2005; 2017). Gravimetric data of the national Portuguese grid was also used to increase the geographical coverage of the existing seismic data, which was limited to the western part and central part of the Lower Tagus Basin (Carvalho et al 2017).
- 400 Seismic reflection data were used, where available, to determine the depth of the base of the Mesozoic, which was only reached by a few exploration wells. In contrast, aeromagnetic data were used across the entire basin (Carvalho et al. 2014). These datasets do not allow a precise estimate to the depth of pre-Mesozoic rocks; in fact, the acoustic basement in seismic data is often coincident with the Top Dagorda





salt member (Hettangian) (e.g., Watkinson, 1989; Carvalho et al., 2005; Alves et al., 2003) and,
occasionally, the Triassic Silves Formation. In the areas where the basement was estimated via magnetic data models, errors are also expected due to the non-uniqueness of potential-field methods. Despite the calibration of seismic and magnetic data with some sparse boreholes, depth errors in the top of the pre-Mesozoic rocks may reach a few hundred meters in some areas.



410 Figure 5 Offshore: Depth to the Top Paleozoic marker, or Acoustic Basement marker for the majority of the Western Mediterranean region. Exceptions are the Valencia Trough and the Alboran Basin, where the basement marker corresponds to the Base Cenozoic marker or the so-called Oligocene unconformity. Onshore: Depth to the top of the Paleozoic Basement interpreted as the Paleozoic-cover sequence boundary or Hercynian discordance (Garcia-Lobón et al., 2020 and references therein).

415 3.2 Offshore Iberia

3.2.1 West Atlantic margin

The interpreted 2D multi-client seismic reflection data corresponds to a reprocessed seismic grid acquired from TGS during the PDT00 and PD000 cruises and from the IAM seismic survey profiles (IAM-4, 5, 8, 9, 10, 11, T1, T2, GB1, GB2, GB3). Details on the acquisition parameters and processing data for the two

420 cruises can be found in (TGS, 2001) and Banda et al. (1995) and Torne et al. (2018), respectively. Figures3 and 4 show the location of seismic profiles included in the database.





The interpretation of the Base Cenozoic and Top Paleozoic markers is based on regional (2-D) seismic data together with unpublished outcrop and well data (Figs. 5 and 6). The new data are of good enough quality for interpreters to mark a Top Basement stratigraphic marker with confidence, though the real

- 425 morphology of such a basal horizon is somehow masked by the poor resolution of the data at its depth of occurrence. Nevertheless, the base of Meso-Cenozoic strata is clear on the new, reprocessed TGS data. In this work, the criteria of Driscoll et al. (1995), Sinclair et al. (1995), Alves et al. (2009) and Soares et al. (2012) were used in the identification of key tectonic events affecting the North Atlantic region. Therefore, the two stratigraphic markers mapped in the available dataset were correlated with borehole and outcrop
- 430 data acquired from published and unpublished information from the Lusitanian Basin (Atrops and Marques, 1986; Wilson et al., 1989; Hiscott et al., 1990; Alves et al., 2002, 2003; Dinis et al., 2008), Porto Basin (Moita et al., 1996), Iberia Abyssal Plain (Wilson et al., 1996, 2001; Eddy et al., 2017), and proximal NW Iberia (Groupe Galice, 1979; Boillot et al., 1989; Murillas et al., 1990, Tucholke et al., 2007).

Unpublished information from exploration wells Pe-1, Go-1, 20B-1, 5A-1 and Lu-1 in West Iberia,

- together with dredge data published in Mougenot et al. (1989), were used locally to corroborate our seismic-stratigraphic interpretations. DSDP Site 398 and ODP Sites 637-641, 897-901 and 1065-1070 comprise important information used to correlate seismic-stratigraphic units across the study area (Fig. 1b). These data are complemented with information from DSDP Site 120 and IODP Sites U1385, U1391 and U1588 which recently drilled the SW Iberian margin (Hernández-Molina et al., 2013; Hodell et al.,
- 440 2023) (Fig. 1). All data were integrated in a Schlumberger's Petrel® project so that structural, magnetic and seismic stratigraphic data could be analyzed together.

3.2.2 Alentejo Basin (continental shelf)

The Top Basement and Base Cenozoic stratigraphic markers were gathered from the interpretation of the 1984 acquired GSI seismic reflection profiles (Carvalho, 1995), calibrated by available well data (GPEP,

- 1986), and geological outcrop information obtained from dragging and multi-channel seismic reflection data of Mougenot (1989). The seismic reflection data interpretation was assisted with gravimetric data (free air anomaly data collected also along the GSI profiles) and aeromagnetic data acquired in 1969 by Fairey Surveys Limited. Descriptions of the seismic and potential field datasets can be found in Carvalho (1995). Location of seismic lines included in the database are shown in Figs. 3 and 4.
- 450 Potential field data allowed the identification and separation of basement uprises or lows (pre-Mesozoic units), from salt and igneous structures. The structural interpretation obtained from seismic data was also compared with derivative maps of the gravimetric and magnetic anomaly maps, such as analytical





continuations to several altitudes, horizontal derivatives, vertical derivatives, shaded relief, etc. Seismic interpretation was used afterwards as a starting point for the joint 2.5D forward modeling of magnetic and

455 gravimetric data using freeware software (Webring, 1985). The base of the Mesozoic horizon was further corroborated by 3D gravimetric modeling using the software of Broome (1991), which uses the method of Plouff (1976).

3.2.3 Algarve Basin

The geophysical data used to define the Top Basement and Base Cenozoic markers consist of a highresolution marine gravity survey and a 2D regional seismic reflection survey (TGS, 2001) and represent a total coverage (58 lines; 5,820 km) of 17,890 km², extending from the shelf to the deep part of the Algarve Basin (Figure 2). The gravity data provided by TGS has been used to further constrain the top of basement data in areas where seismic data coverage was poor or lacked resolution. Well data provided by DGGE (Direcção Geral de Geologia e Energia) and from Lanaja et al. (1987) were used as constraints.

- 465 The seismic-stratigraphic framework was simplified and divided into four seismic-stratigraphic units based on their seismic character and well to seismic calibration (Matias, 2005; 2007), spanning from the Paleozoic basement to Late Cenozoic sediments. Mapping of the top of the basement was aided by the results from gravity enhancement maps and inversion (Matias, 2007). A time-to-depth conversion of the interpreted horizons was performed using a layer-cake approach, as detailed in Matias (2007). Location
- 470 of seismic lines included in the database are shown in Figs. 3 and 4.

3.2.4 Western Mediterranean

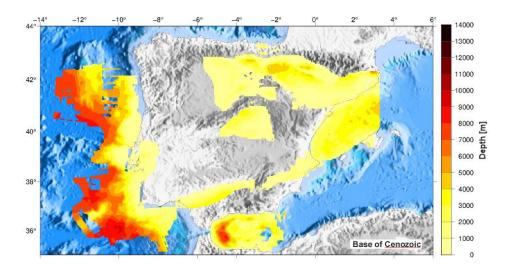
Data of the depth to the acoustic basement for the Western Mediterranean region have been downloaded from SEOANE (Sea Scientific Open Data Publication; Bellucci et al. (2021), doi: 10.17882/80128). These data derive from the compilation and reprocessing, and in some cases digitalization, of available industry

- 475 and academia multichannel seismic profiles and well log suites. All these data have been acquired since the 1960's and cover the westernmost Mediterranean Neogene basins, namely the Valencia Trough and the Algerian and Alboran basins. As detailed in Belluci et al. (2021), the interpretation of the Top Basement marker extends across all geomorphological domains, ranging from the shelf to the deep basin (Fig. 2). It serves as the boundary separating the chaotic seismic facies of the substratum from the stratified
- 480 seismic facies of the sedimentary column. In the Alboran and Valencia basins, the Top Basement horizon coincides either with the Base Cenozoic or the so-called Oligocene unconformity, as documented in studies such as Do Couto et al. (2014), Pellen et al. (2016), and Etheve et al. (2016) (Figs. 3 and 4). For more detailed information the reader is referred to the work of Belluci et al. (2021) and references therein.





As the original data file presents different information relative to the age of the acoustic basement, we split the original file into three subfiles corresponding to the Valencia Trough and Alboran Basin regions (Base Cenozoic or the Oligocene unconformity) and the Algerian basin (boundary between chaotic and stratified seismic facies). For more details, please refer to Table S1. Location of seismic lines included in the database are shown in Figs. 3 and 4.



490 Figure 6 Offshore and onshore depth to the Base Cenozoic marker. Main references from which data have been gathered are shown in Table S1. Additional references can also be found throughout the text.

4. Influence of sediment thickness and nature on geothermal potential

While it is generally acknowledged that sediments can function as thermal insulators, impeding the upward heat transfer from deeper layers, the thermal conditions at a specific site - including surface heat

- 495 flow, sediment and underlying layer thermal conductivity, and also radiogenic heat production exert a profound influence on subsurface temperature distribution. To investigate how sediments may influence the thermal field, we have systematically calculated the variation in the depth of the 150°C isotherm considering variable surface heat flow values, sediment thickness, thermal conductivity variations, and a fixed radiogenic heat production. Temperature profiles have been computed in one dimension,
- 500 considering surface heat flow values ranging from 40 to 120 mW/m², a range that is representative of the mean and maximum heat-flow values recorded in the Iberian Peninsula. We have also considered standard values of radiogenic heat production for sediments and crust at, respectively, 1 μ W/m³ and 3×e^(z/10)





 μ W/m³. Other parameters considered were a crustal thermal conductivity of 3.1 W/mK and a mean surface temperature of 15°C.

- 505 Figure 7 shows the variations in depth of the 150°C isotherm concerning sediment thickness, surface heat flow, and four different thermal conductivity values for the sediments (panels Fig. 7A to D). The calculated trend suggests that, given a constant measured surface heat flow and constant thermal conductivity, the isotherm's depth decreases as sediment thickness increases until it reaches a critical threshold depth. Beyond this depth value, the isotherm is stable. Our results also show that, as expected,
- 510 for a specific value of thermal conductivity, an increase in surface heat flow results in the relative shallowing of the isotherm, while a decrease in surface heat flow produces the opposite effect. It is also interesting to note how the increase in thermal conductivity correlates with a greater deepening of the 150°C isotherm for the same heat flow and sediment thickness values. Comparing Fig. 7A (showing the minima in conductivity values) and Fig. 7D (representing the maxima in conductivity values), one
- 515 observes that for a constant heat flow value, say 70 mW/m², the 150°C the isotherm is significantly deepened as conductivity increases. Additionally, we observe that changes in sediment thickness wield more influence at lower thermal conductivity values. For instance, is one assumes a thermal conductivity of 1.27 W/mK and a surface heat flow of 70 mW/m², the isotherm depth is reduced until sediment thickness reaches approximately 3.5 km. Beyond this point, the isotherm stabilizes at a constant depth
- 520 (Fig. 7A). Conversely, when assuming higher conductivity values, e.g. approaching the conductivity of the crust (e.g., 3.0 W/mK), the effect of any increase in sediment thickness is notably reduced (Fig. 7D).

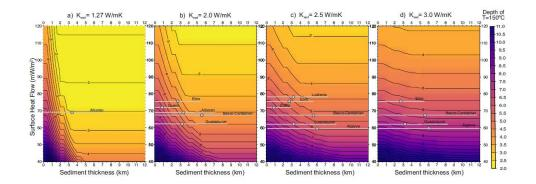


Figure 7 Depth to the 150°C isotherm as a function of sediment thickness and surface heat flow, assuming four different thermal conductivities for sediments: (A) 1.27 W/m K, (B) 2.0 W/m K, (C) 2.5 W/m K and 525 (D) 3.0 W/m K. Crustal conductivity is kept constant at 3.1 W/m K. Radiogenic heat production is 1 μ





W/m3 and $3 \times e(z/10) \mu$ W/m3 for the sediments and crust, respectively. Each basin is shown by a horizontal grey line indicating the average surface heat flow value and average sediment thickness at the calculated site (grey dot). The minimum to maximum sediment thickness in the basin is indicated with the grey line.

- 530 Based on the findings presented in Fig. 7, we have computed an initial estimate of the depth of the 150°C isotherm for the onshore basins presented in this study, where surface heat flow is known, following the published values from Fernàndez et al., (1998) and compiled in the International Heat Flow Commission (Fuchs et al., 2023). As for thermal conductivities, we have taken the average thermal conductivities values in Torne et al. (2023). For instance, considering the Ebro Basin and the Guadalquivir Basin as end-
- 535 members for relatively high and low average heat flow values, respectively 75 mW/m² and 62 mW/m², we observe that for a constant conductivity of 2.0 W/mK, the depth of the isotherm in the Ebro Basin is considerably shallower (ranging from 6 km with no sediments to 3.75 km for a sediment thickness of 3.75 km) compared to the Guadalquivir Basin. In the Guadalquivir Basin, for equivalent sediment thickness values, the isotherm depth fluctuates between 7.75 km and 4.50 km, respectively. This difference is
- 540 attributed to the higher average heat flow values observed in the Ebro Basin compared to the Guadalquivir Basin. Additionally, increases in thermal conductivity lead to a rise in the isotherm depth, shifting to 6 km and 4.6 km in the Ebro Basin and to 7.75 and 5.70 km in the Guadalquivir Basin. However, it is important to stress that in both basins the impact of increasing conductivity results in the isotherm being situated at a greater depth, with it being less sensitive to variations in sediment thickness; this is clear
- 545 when one compares panels A to D in Fig. 7. Such an observation generally confirms the impact of sediment thickness and thermal conductivity on the spatial distribution of the 150°C isotherm, with a heightened significance in areas characterized by lower heat flow values.

5. Data availability

The SedDARE is available in the Spanish National Research Council repository, DIGITAL.CSIC
(<u>https://doi.org/10.20350/digitalCSIC/16277</u>) (Torne et al., 2024). A detailed list of the datasets can be found in Table S1.

6. Conclusions

Analyzing sediments is crucial for understanding a region's geological history, subsurface structure, and potential resources. The thickness and properties of sediment layers play a crucial role in subsurface

555 exploration, providing valuable insights for building more accurate geophysical models. Additionally, studying sediment properties is essential for assessing and mitigating geohazards, and informing





infrastructure planning and engineering. In summary, curating sediment data is essential for advancing knowledge and sustainable management of resources, protecting the environment, and making informed decisions across various scientific, economic, and social domains.

- 560 SedDARE-IB database has been created to facilitate the reuse and preservation of existing data by future generations of geoscientists. It achieves this by hosting sediment data in the online institutional repository DIGITAL.CSIC (Torne et al., 2024). The database accomplishes the international mandates of open-access data and the FAIR principles of data management. The database is a result of close collaboration between Portuguese and Spanish research teams, aiming to make available sediment data of the Iberian
- 565 Peninsula easily accessible. Presently, SedDARE contains 29 datasets of isobath maps depicting the Top of Basement and base of Cenozoic stratigraphic markers of the Iberian Peninsula and its surrounding margins.

As an example of the use of the data set, we conducted a systematic thermal analysis examining the influence of the sediment thickness on the depth location of the 150°C isotherm. The obtained results

- 570 indicate a complex relationship between isotherm depth and sediment thickness. While an increase in sediment thickness initially results in higher temperatures at relatively shallow depths, there is a critical threshold value in sediment thickness beyond which the 150°C isotherm stabilizes at a constant depth. Moreover, an increase in thermal conductivity correlates with a deepening of the 150°C isotherm, while an increase in heat flow leads to the opposite effect.
- 575 When comparing the Ebro and the Guadalquivir basins as end-members of basins with relatively high and low average heat flow values (75 mW/m² and 62 mW/m², respectively), one records differences in the depth of the 150°C isotherm between 1 and 1.5 km. The trend is one of a deeper 150°C isotherm whenever a relatively higher thermal conductivity is recorded.

The spatial distribution of the 150°C isotherm is notably affected by variations in thermal conductivity,
with a heightened significance in those basins characterized by lower heat flow values. Here, the impact of thermal conductivity is particularly pronounced, influencing the isotherm depth to a greater extent than variations in sediment thickness.

Author contributions

MT, IJ-M, AG, TA, JC and ER conceived the idea. MT, CA, HH, AB worked on the data curation and
 collation of the datasets of the Iberia Alpine foreland basins (JLGL, CA, MT, AB) and Western
 Mediterranean basins (HH, MT). TS, JC, ER, HM worked on the data curation and collation of the datasets





of the deep offshore Atlantic Margin, Alentejo and Algarve basins. IJ-M and MT conducted the thermal calculations. JC, JV, TA, HH, and ER prepared the geological section of the paper. MT and AB managed the uploading of datasets into DIGITAL.CSIC. MT prepared the original manuscript; all authors
contributed to the review and editing. TA handled English editing of the manuscript.

Competing interests

The contact author has declared that none of the authors has any competing interests.

Disclaimer

Data are published without any warranty, express or implied. The user assumes all risk arising from his/her

595 use of data. Data are intended to be research-quality, but it is possible that the data themselves contain errors. It is the sole responsibility of the user to assess if the data are appropriate for his/her use, and to interpret the data accordingly. Authors welcome users to ask questions and report problems.

Publisher's note: Copernicus Publications remains neutral with regard to jurisdictional claims made in the text, published maps, institutional affiliations, or any other geographical representation in this paper.

600 While Copernicus Publications makes every effort to include appropriate place names, the final responsibility lies with the authors.

Acknowledgments

This work has been performed using the facilities of the Laboratory of Geodynamic Modeling from Geo3BCN-CSIC. Figures 1 to 7 were totally or partly drawn using GMT software (Wessel et al., 2019).

605 The authors thank xxxx anonymous reviewers for their comments and suggestions that have improved the previous version of this manuscript. TGS is acknowledged for the provision of seismic data on the entire Atlantic Margin of Iberia.

Financial support

This research has been partly supported by the project funded by the Spanish Government GeoCAM (PID2022-139943NB-I00) and GEOADRIA (PID2022-139943NB-I00). The onshore Iberia data sets were compiled under the umbrella of the ALGECO2 project (IGME-CSIC). The Lower Tagus Basin and Alentejo datasets were prepared by JC under the scope of academic thesis and updated during projects SISMOD/LISMOT-Finite Seismic Source Modeling by Joint Inversion of Seismic and Geodesic Data and Strong Ground motion in the Lower Tagus Valley" (PTDC/CTE-GIN/82704/2006) and NEFITAG-Strong





615 Ground Motion and Near Field Effects in the Lower Tagus Region" (PTDC/CTE-GIX/102245/2008), financed by the Portuguese Foundation for Science and Technology. AMGG received a grant (FJC2021-047434-I) funded by MICIU/AEI /10.13039/501100011033 and by "European Union NextGenerationEU/PRTR".

References

Alonso-Zarza, A.M., Clavo, J.P., Silva, P.G., Torres, T. (2004). Cuenca del Tajo. In: Geología de España, Vera, J.A. (ed). SGE-IGME, 556-561. ISBN: 84-7840-546-1.

Anadón, P., and Roca, E., (1996). Geological Setting of the Tertiary basins of Northeast Spain. In: Tertiary

625 Basins of Spain: The Stratigraphic Record of Crustal Kinematics, Friend, P.F. & Dabrio, C.J. (Eds.). Cambridge University Press. ISBN 10: 0521461715.

Alves, T.M. (2024). Networks of geometrically coherent faults accommodate Alpine tectonic inversion offshore southwestern Iberia. Solid Earth, 15, 1, 39-62. <u>https://doi.org/10.5194/se-15-39-2024</u>

Alves, T. M., and Cunha, T. A. (2018). A phase of transient subsidence, sediment bypass and deposition

630 of regressive-transgressive cycles during the breakup of Iberia and Newfoundland. Earth and Planetary Science Letters, 484, 168-183. <u>https://doi.org/10.1016/j.epsl.2017.11.054</u>

Alves, T. M., R. L. Gawthorpe, D. H. Hunt, J. H. Monteiro (2002), Jurassic tectono-sedimentary evolution of the Northern Lusitanian Basin (offshore Portugal), Mar. Pet. Geol., 19, 727–754, https://doi.org/10.1016/S0264-8172(02)00036-3.

635 Alves, T. M., G. Manuppella, R. L. Gawthorpe, D. H. Hunt, J. H. Monteiro (2003), The depositional evolution of diapir- and fault-bounded rift basins: Examples from the Lusitanian Basin of west Iberia, Sediment. Geol., 162, 273–303, <u>https://doi/10.1016/S0037-0738(03)00155-6</u>.

Alves, T. M., Moita, C., Cunha, T., Ullnaess, M., Myklebust, R., Monteiro, J. H., Manuppella, G. (2009): Diachronous evolution of Late Jurassic–Cretaceous continental rifting in the northeast Atlantic (west

640 Iberian margin), Tectonics, 28, TC4003, <u>https://doi.org/10.1029/2008TC002337</u>.





Antón, L., Rodés, A., De Vicente, G., Pallàs, R., Garcia-Castellanos, D., Stuart, F. M., Bourlès, D. (2012). Quantification of fluvial incision in the Duero Basin (NW Iberia) from longitudinal profile analysis and terrestrial cosmogenic nuclide concentrations. Geomorphology, 165, 50-61.

Antón, L., Muñoz-Martín, A., De Vicente, G. (2019). Quantifying the erosional impact of a continentalscale drainage capture in the Duero Basin, northwest Iberia. Quaternary Research, 91(2), 457-471.

Arche, A., Evans, G., Clavell, E. (2010). Some considerations on the initiation of the present SE Ebro river drainage system: Post-or pre-Messinian? Journal of Iberian Geology, 36, 73–85.

Arenillas, A., Mediato, J. F., García Crespo, J., Nita, R., Molinero, R., García Lobón, J.L., Heredia, N, Marín, C., López, F.L., Pueyo, E.L., Martínez-Orio, R., et al. (2014). Atlas de estructuras del subsuelo
susceptibles de almacenamiento geológico de CO2 en España. ISBN: 978-84-7840-935-8; 211 pp.

Ayala, C., Torne, M., Roca, E. (2015). A review of the current knowledge of the crustal and lithospheric structure of the Valencia Trough Basin. Boletín Geologico y Minero, 126 (2-3), pp. 533-552. ISSN: 03660176

Atrops, F., and B. Marques (1986), Mise en évidence de la zone à platynota (Kimméridgien inférieur)
dans le massif du Montejunto (Portugal); consequences stratigraphiques et paléontologiques, Geobios, 19, 537–547, https://doi.org/10.1016/S0016-6995(86)80053-5.

Banda, E., Torne, M., The Iberian Atlantic Margins Group (1995). Iberian Atlantic Margins Group investigates deep structure of ocean margins. Eos, 76, 25–29. <u>https://doi.org/10.1029/EO076i003p00025</u>

Barnolas, A., Civis, J., Larrasoaña, J.L., Pujalte, V., Scmitz, B., García-Castellanos, D., Sierro, F.J., van

660 den Berg, B.C.J. C. (2019). Alpine Foreland Basins. In: Quesada and J. T. Oliveira (eds.), The Geology of Iberia: A Geodynamic Approach. Regional Geology Reviews. Springer, Cham. <u>https://doi.org/10.1007/978-3-030-11190-8_2</u>.

Bellucci M., Pellen R., Leroux E., Bache F., Garcia M., Do Couto D., Raad F., Blondel S., Rabineau M., Gorini C., Moulin M., Maillard A., Lofi J., Del ben A., Camerlenghi A., Poort J., Aslanian D. (2021). A

665 comprehensive and updated compilation of the seismic stratigraphy markers in the Western Mediterranean Sea. SEANOE. <u>https://doi.org/10.17882/80128</u>





Boillot, G., J. Girardeau, and E. L. Winterer (1989), Rifting processes of the west Galicia margin, Spain, in Extensional Tectonics and Stratigraphy of the North Atlantic Margins, edited by A. J. Tankard, and H. R. Balkwill, AAPG Mem., 40, 363–377.

670 Berástegui, X., Banks, C.J., Puig, C., Taberner, C., Waltham, D., Fernàndez, M. (1998). Lateral diapiric emplacement of Triassic evaporites at the southern margin of the Guadalquivir Basin, Spain. Geological Society, London, Special Publications, 134, 49 – 68. <u>https://doi.org/10.1144/GSL.SP.1998.134.01.04</u>.

Boillot, G., Féraud, G., Recq, M., Girardeau, J. (1989). Undercrusting by serpentinite beneath rifted margins. Nature, 341, 6242, 523-525.

675 Borges, J. F., Fitas, A.J., Bezzeghoud, M. Teves-Costa, P. (2001) Seismotectonics of Portugal and its adjacent Atlantic area, Tectonophysics, 337, 373-387.

Broome, J. (1991). G3D: A Three-dimensional Gravity Modelling Program for IBM-Compatible Micro-Computers, Geological Survey of Canada, p 53.

Cabral, J. (1995) Neotectónica em Portugal Continental, 1rst edn., Memórias do Instituto Geológico e 680 Mineiro, Lisboa, 31.

Cabral, J., Moniz, C., Ribeiro, P., Terrinha, P., Matias, L. (2003). Analysis of seismic reflection data as a tool for the seismotectonic assessment of a low activity intraplate basin- the Lower Tagus Valley (Portugal), Journal of Seismology, 7, 431-447.

Cámara, P. Salt and strike-slip tectonics as main drivers in the structural evolution of the Basque-

685 Cantabrian Basin, Spain. In: Permo-Triassic Salt Provinces of Europe, North Africa and the Atlantic Margins. Elsevier, 2017. p. 371-393.

Carminati, E., Lustrino, M., Doglioni, C., 2012. Geodynamic evolution of the central and western Mediterranean: tectonics vs. igneous petrology constraints. Tectonophysics 579, 173–192. https://doi.org/10.1016/j.tecto.2012.01.026.

690 Carvalho, J. (1995). Study of the South Portuguese Zone and Adjacent Atlantic Margin using Geophysical Data, Msc thesis, University of Lisbon, pp 154.

Carvalho, J., Matias, H., Torres, L., Pereira, R., Manupella, G., Mendes-Victor, L. (2005). The structural and sedimentary evolution of the Arruda and Lower Tagus sub-basins, Portugal. Marine & Petroleum Geology, Vol. 22, 3, 427-453. <u>https://doi.org/10.1016/j.marpetgeo.2004.11.004</u>





695 Carvalho, J., Matias, H., Rabeh, T, Menezes, P. T., Barbosa, V., Dias, R., Carrilho, F. (2012). Connecting onshore structures in the Algarve with the southern Portuguese continental margin: The Carcavai fault zone: Tectonophysics, <u>https://doi.org/10.1016/j.tecto.2012.08.011</u>

Carvalho, J., Rabeh, T., Dias, Rui, Dias, Ruben, Pinto, C.C., Oliveira, T., Cunha, T, Borges, J. (2014). Tectonic and Neotectonic Implications of a New Basement Map of the Lower Tagus Valley, Portugal.

700 Tectonophysics, 617, 88-100. <u>http://doi.org/10.1016/j.tecto.2014.01.017</u>.

University, 1 (1991), pp. 355-368

Carvalho, J., Pinto, C., Rabeh, T., Dias, R., Torres, L., Borges, J., Torres, R., Duarte, H. (2017). Tectonic Evolution of an Intraplate Basin: The Lower Tagus Cenozoic Basin, Portugal, Basin Research, 29 (5), 636-557. <u>https://doi.org/10.1111/bre.12193</u>.

Casas-Sainz, A.M., and Faccenna, C., 2001. Tertiary compressional deformation of the Iberian plate. 705 Terra Nova, 13, 4: 281-288. https://doi.org/10.1046/j.1365-3121.2001.00355.x

Casas-Sainz, A., and De Vicente, G. (2009). On the tectonic origin of Iberian topography. Tectonophysics, 474: 214-235. <u>https://doi.org/10.1016/j.tecto.2009.01.030</u>

Casini, G., Vergés, J., Drzewiecki, P., Ford, M., Cruset, D., Wright, W., Hunt, D., 2023. Reconstructing the Iberian Salt-Bearing Rifted Margin of the Southern Pyrenees: Insights from the Organyà Basin.
710 Tectonics, 42, 7. https://doi.org/10.1029/2022TC007715

Clavell, E., and Berastegui, X. (1991). Petroleum geology of the Gulf of Valencia. In: Generation, Accumulation and Production of Europe's Hydrocarbons. A.M. Spencer (Ed.), Spec. Publ. EAPG, Oxford

Civis, J. and Vera, J. A. (2004). Cuencas cenozoicas. In: Geología de España, Vera, J.A. (ed). SGE-IGME, 531-533. ISBN: 84-7840-546-1.

Comas, M.C., García-Dueñas, V., Jurado, M.J., 1992. Neogene tectonic evolution of the Alboran Sea from MCS data. Geomarine Letters, 12, 157–164.

Coppier, G., and Mougenot, D. (1982). Stratigraphie sismique et evolution geologique des formations neogenes et quaternaires de la plate-forme continentale portugaise au sud de Lisbonne. Bulletin de la

720 Société Géologique de France (1982) S7-XXIV (3): 421–431. <u>https://doi.org/10.2113/gssgfbull.S7-XXIV.3.421</u>





Costa, E., Garcés, M., López-Blanco, M., Beamud, E., Gómez-Paccard, M., Larrasoaña, J.C. (2009). Closing and continentalization of the South Pyrenean foreland basin (NE Spain): magnetochronological constraints. Basin Research, 22, 6, 904-917. <u>https://doi.org/10.1111/j.1365-2117.2009.00452.x</u>

725 Cunha, P. P. (2019). Cenozoic Basins of Western Iberia: Mondego, Lower Tejo and Alvalade Basins, In: The Geology of Iberia: A Geodynamic Approach, Quesada, C. and Oliveira, J.T. (eds). 4, 105-130. <u>https://doi.org/10.1007/978-3-030-11190-8_4</u>

De Vicente, G., Muñoz-Martín, A., Guimerà, J., Vegas, R., Cloetingh, S. (2004). Estructura Alpina del Antepaís Ibérico. In: Geología de España, Vera, J.A. (ed). SGE-IGME, 589-534. ISBN: 84-7840-546-1

730 De Vicente, G., Cloetingh, S., Van Wees, J.D., Cunha, P. P. (2011) Tectonic classification of Cenozoic Iberian foreland basins. Tectonophysics, 502, 38–61.

Dias, J.M., Nittrouer, C.A. (1984). Continental shelf sediments of northern Portugal. Continental Shelf Research, 3,2, 147-165. <u>https://doi.org/10.1016/0278-4343(84)90004-9</u>

Dias, J.M., Jouanneau, M., Gonzalez, R., Araújo, M.J., Drago, T., Garcia, C., Oliveira, A., Rodrigues, A.,

735 Vitorino, J., Weber, O. (2002) Present day sedimentary processes on the northern Iberian shelf. Progress in Oceanography, 52, 2-4, 249-259. <u>https://doi.org/10.1016/S0079-6611(02)00009-5</u>

Dinis, J. L., J. Rey, P. P. Cunha, P. Callapez (2008), Stratigraphy and allogenic controls of the western Portugal Cretaceous: An updated synthesis, Cretaceous Res., 29, 772–780, https://doi.org/10.1016/j.cretres.2008.05.027.

Do Couto, D., Popescu, S. M., Suc, J. P., Melinte-Dobrinescu, M. C., Barhoun, N., Gorini, C., Auxietre, J. L. (2014). Lago Mare and the Messinian salinity crisis: evidence from the Alboran Sea (S. Spain). Marine and Petroleum Geology, 52, 57-76. <u>https://tel.archives-ouvertes.fr/tel-01148777</u>.

Drago, T., Jouanneau, J. M., Weber, O., Naughton, F., Rodrigues, A. (2000). Environmental factors controlling the depositional facies characteristics of Minho, Douro and Tejo mud patches. In 3rd
745 Symposium on the Iberian Atlantic Margin, Faro (pp. 217-218).

Driscoll, N. W., J. R. Hogg, N. Christie-Blick, G. D. Karner (1995), Extensional tectonics in the Jeanne d'Arc Basin, offshore Newfoundland: Implications for the timing of break-up between Grand Banks and Iberia, in The Tectonics, Sedimentation and Palaeoceanography of the North Atlantic Region, edited by R. A. Scrutton et al., Geol. Soc. Spec. Publ., 90, 1–28.





750 Eddy, M.P., Jagoutz, O., Ibañez-Mejia, M. (2017). Timing of initial seafloor spreading in the Newfoundland-Iberia rift. Geology 45, 527-530.

Etheve, N., de Lamotte, D. F., Mohn, G., Martos, R., Roca, E., Blanpied, C. (2016). Extensional vs contractional Cenozoic deformation in Ibiza (Balearic Promontory, Spain): Integration in the West Mediterranean back-arc setting. Tectonophysics, 682, 35-55.

755 Fernandez, M., Marzan, I., Correia, A., Ramalho, E., 1998. Heat flow, heat production, and lithospheric thermal regime in the Iberian Peninsula. Tectonophysics 291, 29–53. <u>https://doi.org/10.1016/S0040-1951(98)00029-8</u>.

Friend, P.F., and Dabrio, C.J. (Eds.) (1995). Tertiary Basins of Spain: The Stratigraphic Record of Crustal Kinematics. Cambridge University Press. ISBN 10: 0521461715.

760 Ford, M., and Vergés, J. (2021). Evolution of a salt-rich transtensional rifted margin, eastern North Pyrenees, France. Journal of the Geological Society, 178. <u>https://doi.org/10.1144/jgs2019-157</u>

Fuchs et al., 2023, Quality-assurance of heat-flow data: The new structure and evaluation scheme of the IHFC Global Heat Flow Database, Tectonophysics, 863, <u>https://doi.org/10.1016/j.tecto.2023.229976</u>

García-Castellanos, D., and J. C. Larrasoaña (2015). Quantifying the post-tectonic topographic evolution

765 of closed basins: The Ebro basin (northeast Iberia), Geology, 43(8), 663-666. https://doi.org/10.1130/G36673.1

García-Castellanos, D., Fernàndez, M., Torne, M. (2002). Modeling the evolution of the Guadalquivir foreland basin (southern Spain). Tectonics, 21, 3, 9-1-9-17. <u>https://doi.org/10.1029/2001TC001339</u>

García-Castellanos, D., Vergés, J., Gaspar-Escribano, J., Cloetingh, S. (2003). Interplay between
tectonics, climate, and fluvial transport during the Cenozoic evolution of the Ebro Basin (NE Iberia). J. Geophys. Res., 108(B7), 2347. <u>https://doi.org/10.1029/2002jb002073</u>

García Lobón, J.L., Reguera, M.I., Martín León, J., Rey Moral, C., Berrezueta, E.R. (2010a). Plan de selección y caracterización de áreas y estructuras favorables para el almacenamiento geológico de CO2 en España: Resumen ejecutivo. IGME, 76 pp.
775 <u>https://info.igme.es/SidPDF/149000/047/149047_0000001.pdf</u>

García-Lobón, J. L., (director del Proyecto), Alcolea, M., Bastante, R., Escalante, S., Hermida, E., Morante, M., Ruíz, G., Pardos, M., Juez, F. J., Muñoz, J. A., Mencos, J., Roca, E., Gratacós, O., Bello, D.





A., Bausá, J., Arbués, P., Arche, A., Cardona M. A., Cortés, A. L., Baceta, J. I., Murelaga, X., Larrasoaña,J. C. (2010b). Primera Fase del Plan de Almacenamiento Geológico de CO2 del IGME (Proyecto

780 ALGECO2). Volumen II-1- Cadena Pirenaica y Cuenca del Ebro. Geología. Edición: IGME, MADRID, ESP, 2010. Título de colección: Proyecto: Selección y Caracterización de Áreas y Estructuras Geológicas Susceptibles de Constituir Emplazamientos de Almacenamiento de CO2 (ALGECO2). 47 pp y anexos, Código 64046. <u>https://info.igme.es/SidPDF/146000/830/146820_0000001.pdf</u>.

García-Lobón, J. L., (director del Proyecto), Heredia, N., Gómez, J. A., Molinero, R., León, C., Pineda, 785 A., Delgado, B., Varea, R., Álvarez-Pulgar, J. y Navas, M. (2010c). Primera Fase del Plan de Almacenamiento Geologico de CO2 del IGME (Proyecto ALGECO2). Volumen I-1- Cadena Cantábrica v Cuenca del Duero. Geología. Edición: IGME, MADRID, ESP, 2010. Título de colección: Selección y Caracterización de Áreas y Estructuras Geológicas Susceptibles de Constituir Emplazamientos de Almacenamiento de CO2 (ALGECO2). 43 Código 64044. pp у anexos, 790 https://info.igme.es/SidPDF/146000/828/146828_0000001.pdf

García-Lobón, J. L., (director del Proyecto), López, F. L., Hernaiz, P. P., Mediato, J., Peropadre, C., Monleón, O., García, S., Horno, C., Gómez, M., Iribarren, L., Moreno, F., Huerta, P., Biete, C., Hermida, E., Ruiz, G., Gómez, J. J. (2010d). Primera Fase Del Plan De Almacenamiento Geológico de CO2 del IGME (Proyecto ALGECO2). Volumen III -1- Cadena Ibérica y Cuencas del Tajo y de Almazán.

795 Geología. Título de colección: Selección y Caracterización de Áreas y Estructuras Geológicas Susceptibles de Constituir Emplazamientos de Almacenamiento de CO2 (ALGECO2). 246 pp y anexos, Código 64048. <u>https://info.igme.es/SidPDF/146000/832/146832_0000001.pdf</u>

García-Lobón, J. L., (director del Proyecto), Marín, C., López, F., Motis, K., Huerta, J., Navaro, J. J., Martínez del Olmo, W., Plaza, J., Portero J. M. (2010e). Primera Fase Del Plan de Almacenamiento

800 Geológico de CO2 del IGME (Proyecto ALGECO2). Volumen IV -1- Cadenas Béticas y Cuenca del Guadalquivir. Geología. Título de colección: Selección y Caracterización de Áreas y Estructuras Geológicas Susceptibles de Constituir Emplazamientos de Almacenamiento de CO2 (ALGECO2). 33 pp y anexos, Código 64050. <u>https://info.igme.es/SidPDF/146000/834/146834_0000001.pdf</u>

Gibbons, W., and Moreno, T., (eds.) 2002. The Geology of Spain. Geol. Soc. of London, pp 1-349. ISBN 1-86239-127-0. <u>https://doi.org/10.1180/0680834</u>.

Gómez de la Peña, L., Ranero, C.R., Gracia, E., Booth-Rea, G. (2021). The evolution of the westernmost Mediterranean basins. Earth-Science Reviews, 214. <u>https://doi.org/10.1016/j.earscirev.2020.103445</u>





GPEP (1986). Gabinete para a Pesquisa e Exploração de Petróleos, now DPEP. Petroleum Potential of Portugal, Ministry of Environment, Planning and Energy, Lisbon, Portugal, 62 p.

810 Grevemeyer, I., Ranero, C. R., Papenberg, C., Sallares, V., Bartolomé, R., Prada, M., Batista, L., and Neres, M. (2022). The continent-to-ocean transition in the Iberia Abyssal Plain, Geology 50, 615-619, https://doi.org/10.1130/G49753.1.

Groupe Galice (1979). The continental margin off Galicia and Portugal: Acoustical stratigraphy, dredge stratigraphy and structural evolution, Initial Rep. Deep Sea Drill. Proj. 47, 633–662.

815 Hernández-Molina, F. J., Stow, D., Alvarez-Zarikian, C., and Expedition IODP 339 Scientists (2013). IODP Expedition 339 in the Gulf of Cadiz and off West Iberia: decoding the environmental significance of the Mediterranean outflow water and its globa linfluence, Sci. Drilling, 16, 1–11, https://doi.org/10.5194/sd-16-1-2013.

Herrero, A., Alonso Gavilán, G., Colmenero, J.R. (2004). Estratigrafía del subsuelo en el sector noroeste

de la cuenca del Duero (provincia de León). Revista de la Sociedad Geológica de España, 17, 3-4, 199-216. ISNN: 0214-2708.

Hiscott, R. N., R. C. L. Wilson, F. M. Gradstein, V. Pujalte, J. Garcia-Mondejar, R. R. Boudreau, H. A. Wishart (1990), Comparative stratigraphy and subsidence history of Mesozoic rift basins of North Atlantic, AAPG Bull., 74, 60–76.

825 Hodell, D. A., Abrantes, F., Alvarez Zarikian, C. A., and the Expedition 397 Scientists (2023). Expedition 397 Preliminary Report: Iberian Margin Paleoclimate. International Ocean Discovery Program, <u>https://doi.org/10.14379/iodp.pr.397</u>.

Inverno, C. M. C.; Manupella, G.; Zbyszewski, G.; Pais, J.; Ribeiro, M. L. (1993) – Notícia explicativa da folha 42- C Santiago do Cacém. Serviços Geológicos de Portugal, Lisboa.

830 Iribarren, L., Vergés, J., and Fernàndez, M. (2009). Sediment supply from the Betic–Rif orogen to basins through Neogene. Tectonophysics 475, 68–84.

Juarez, M.T., Lowrie, W., Osete, M.L., Meléndez, G., (1998), Evidence of widespread Cretaceous remagnetization in the Iberian range and its relation with the rotation of Iberia Earth and Planetary Science Letters, 160, 729-743.



835 Jurado, M.J., Comas, M.C., 1992. Well log interpretation and seismic character of the Cenozoic sequence in the northern Alboran Sea. Geo-Mar. Lett. 12, 129–136.

Krijgsman, W., Garcés, M., Langereis, C.G., Daams, R., van Dam, J., van der Meulen, A.J., Agustí, J., Cabrera, L. (1996). A new chronology for the middle to late Miocene continental record in Spain. Earth and Planetary Science Letters, 142, 3–4, 367-380. <u>https://doi.org/10.1016/0012-821X(96)00109-4</u>.

840 Lanaja, J.M., Navarro, A., Martinez, J. L., Del Valle, J., Rios, L. M., Plaza, J., Potro, R., Rodriguez de Pedro, J. (1987), Contribucion de la exploracion petrolífera al conocimiento de la geologia de España, Instituto Geologico y Minero de España, Madrid, 465 p.

Llave, E., Hernández-Molina, F., Stow, D., Somoza, L. and Díaz del Rio, V. (2006). The contourite depositional system in the Gulf of Cadiz: an example of drifts with reservoir potential characteristics. In:

845 XXV Aniversario Asociación de Geólogos y Geofísicos Españoles del Petróleo (Martinez del Olmo, W., eds), pp. 53-73

Lopes, F., Cunha, P. P., Le Gall, B. (2006). Cenozoic seismic stratigraphy and tectonic evolution of the Algarve margin (offshore Portugal, southwest Iberian Peninsula). Marine Geology, 231, 1-36.

 Lustrino, M., Duggen, S., Rosenberg, C.L., 2011. The Central-Western Mediterranean: anomalous
 igneous activity in an anomalous collisional tectonic setting. Earth-Sciences Reviews, 104, 1–40. https://doi.org/10.1016/j.earscirev.2010.08.002.

Macchiavelli, C., Vergés, J., Schettino, A., Fernàndez, M., Turco, E., Casciello, E., Torne, M., Pierantoni, P.P., Tunini, L. (2017). A New Southern North Atlantic Isochron Map: Insights into the Drift of the Iberian Plate Since the Late Cretaceous. Journal of Geophysical Research: Solid Erath, 122, 12, 9603-9626.

855 <u>https://doi.org/10.1002/2017JB014769</u>.

Maillard, A., Mauffret, A., Watts, A.B., Torné, M., Pascal, G., Buhl, P., Pinet, B. (1992). Tertiary sedimentary history and structure of the Valencia trough (western Mediterranean). Tectonophysics, 203,1–4, 57-75. https://doi.org/10.1016/0040-1951(92)90215-R.

Martínez del Olmo, W. (1996). E3 depositional sequences in the Gulf of Valencia tertiary basin. In P.

Friend & C. J. Dabrio (Eds.), Tertiary basins of Spain: The stratigraphic record of crustal kinematics (pp. 55–67). Cambridge: Cambridge University Press. <u>https://doi.org/10.1017/CBO9780511524851.012</u>.





Martinez del Olmo, W., Garcia Mojonero, C., Torrescusa, S. (2006). The Guadalquivir and Gulf of Cadiz gas basins (SW Spain). In: XXV Aniversario Asociación de Geólogos y Geofisicos Espanoles del Petróleo (Martinez del Olmo, W., eds), pp. 105-120.

865 Martins, L.T., J. Madeira, N. Youbi, J. Munhá, J. Mata, R. Kerrich (2008). Rift-related magmatism of the Central Atlantic magmatic province in Algarve, Southern Portugal: Lithos 101, p. 102–124.

Matias, H. (2007). Hydrocarbon Potential of the Offshore Algarve Basin: PhD Thesis, Faculdade de Ciências da Universidade Nova de Lisboa, 324 p.

Matias, H., Barbosa, V., Menezes, P., Sandnes, F., Matias, L., Santos, F., Reidun, M. (2005). Offshore
870 Algarve Basin, Portugal: Morphology of Paleozoic "Basement" and Influence on Mesozoic Sedimentation: AAPG Conference & Exibition, Calgary.

Matias, H., W. U. Mohriak, P. Menezes, F. Sandnes, V. C. F Barbosa, L. Matias, F. Santos (2005). Salt distribution and morphology in the offshore Algarve Basin, in P. Post, and N. Rosen, eds, Petroleum Systems of Divergent Continental Margin Basins: Proceedings of the 25th Annual Bob F. Perkins

875 Research Conference, Gulf Coast Section SEPM, p. 481-509.

Matias, H., Sandnes, F., Cabrita Da Silva, V., Matias, L., F. Santos (2007). Analysis of the Petroleum System in the Western Gulf of Cadiz: Offshore Algarve Basin, AAPG Energy Conference & Exhibition, 18-21 November, Athens, Greece.

Matte, P. and Ribeiro, A. (1975). Former et orientation de l'éllipsoide de déformation dans la virgation

hercynienne de Galice. Rélations avec le plissement et hipothèses sur la génèse de l'arc Ibero-Armoricain.
 Comptè Rendus de l'Académie des Sciences de la Terre Paris 280, 2825–2828.

Medialdea, T., R. Vegas, L. Somoza, J. T. Vásquez, A. Maldonado, V. Diáz-del-Rio, A. Maestro, D. Córdoba, M. C. Férnandez-Puga (2004). Structure and evolution of the" Olistostrome" complex of the Gibraltar Arc in the Gulf of Cádiz (eastern Central Atlantic): evidence from two long seismic cross-

885 section: Marine Geology, v. 209, p. 173-198.

Mikeš, D. (2010). The Upper Cenozoic evolution of the Duero and Ebro fluvial systems (N-Spain): Part I. Paleogeography; Part II. Geomorphology. Central European Journal of Geosciences, 2(3), 420–432. https://doi.org/10.2478/v10085-010-0017-4.





Miranda, R., Valadares, V., Terrinha, P., Mata, J., Azevedo, M. R., Gaspar, M., Kullberg, J. C., and
Ribeiro, C. (2009). Age constraints on the Late Cretaceous alkaline magmatism on the West Iberian Margin, Cretaceous Res., 30, 575-586, <u>https://doi.org/10.1016/j.cretres.2008.11.002</u>.

Mougenot, D. (1989). Geology of the Portuguese Margin (in portuguese), Instituto Hidográfico, Lisboa, pg. 259.

Moita, C., Pronk, E., Pacheco, J. (1996). Porto Basin: Seismic interpretation report. Unpublished report,
MILUPOBAS, Project, EU Contract JOU2-CT94-0348, 47p.

Muñoz Martín, A., and De Vicente, G. (1998). Origen y relación entre las deformaciones y esfuerzos alpinos de la zona Centro-Oriental de la Península Ibérica. Revista Sociedad Geológica de España, 11 (1-2).

Murillas, J., D. Mougenot, G. Boillot, M. C. Comas, E. Banda, A. Mauffret (1990). Structure and
evolution of the Galicia Interior basin (Atlantic western Iberian continental margin), Tectonophysics, 184, 297–319, https://doi.org/10.1016/0040-1951(90)90445-E.

Neres, M., Terrinha, P., Noiva, J., Brito, P., Rosa, M., Batista, L., Ribeiro, C. (2023). New Late Cretaceous and CAMP Magmatic Sources off West Iberia, From High-Resolution Magnetic Surveys on the Continental Shelf. Tectonics, 42, 7. <u>https://doi.org/10.1029/2022TC007637</u>

905 Pais, J., Cunha, P.P., Pereira, D., Legoinha, P., Dias, R., Moura, D., Silveira, A. B., Kullberg, J. C. & González-Delgado, J.A. (2012). The Paleogene and Neogene of Western Iberia (Portugal): A Cenozoic Record in the European Atlantic Domain. 1rst ed., Springer, 156 p.

Palain, C. (1976). Une série détritique terrigène, les "Grès de Silves": Trias et Lias Inférieur du Portugal: Ser. Geol. Portugal, Memória nº 25, Lisboa, p. 377.

910 Pascal, G., Torne., M., Buhl, P., Watts, A.B., Mauffret, M. (1992). Crustal and velocity structure of the Valencia Trough (western Mediterranean), Part II. Detailed interpretation of five Expanded Spread Profiles. Tectonophysics, 203, 1-4, 21-35. <u>https://doi.org/10.1016/0040-1951(92)90213-P</u>.

Pellen, R., Aslanian, D., Rabineau, M., Leroux, E., Gorini, C., Silenziario, C., Blanpied C., and Rubino, J. L. (2016). The Minorca Basin: a buffer zone between the Valencia and Liguro-Provençal Basins (NW 915 Mediterra-nean Sea). Terra Nova, 28(4), 245-256.





Pereira, R. N., and T. M. Alves (2012). Tectono-stratigraphic signature of multiphased rifting on divergent margins (deep-offshore Southwest Iberia, North Atlantic), Tectonics, 31, TC4001. https://doi.org/10.1029/2011TC003001.

Pereira, R., and Alves, T. M. (2013). Crustal deformation and submarine canyon incision in a Meso-

920 Cenozoic first-order transfer zone (SW Iberia, North Atlantic Ocean), Tectonophysics., 601, 148-162, https://doi.org/10.1016/j.tecto.2013.05.007.

Plouff, D., (1976), Gravity and magnetic fields of polygonal prisms and application to magnetic terrain corrections', Geophysics, 41, 727-741.

Puigdefàbregas, C., Muñoz, J.A., Vergés, J. (1992). Thrusting and foreland basin evolution in the southern
925 Pyrenees. McClay, K. Thrust Tectonics. Chapman Hall, London, 247–254.

Quesada, C., and Oliveira, J. (eds) (2019). The Geology of Iberia: A Geodynamic Approach. Regional Geology Reviews. Springer, Cham. https://doi.org/10.1007/978-3-030-11295-0_1

Ramos, A., Fernández, O., Torne, M., Sánchez de la Muela, A., Muñoz, J.A., Terrinha, P., Manatschal, G., Salas, M.C. (2017). Crustal structure of the SW Iberian passive margin: The westernmost remnant of

930 the Ligurian Tethys?. Tectonophysics, 705, 42-62. <u>http://dx.doi.org/10.1016/j.tecto.2017.03.012</u>

Rasmussen, Erik S., Lomholt, S., Anderson, C. & Vejbaek, O.V. (1998). Aspects of the structural evolution of the Lusitanian Basin in Portugal and the shelf and slope area offshore Portugal. Tectonophysics, 300, 199-225.

Ribeiro, A., Cabral, J., Baptista, R. & Matias, L. (1996) Stress pattern in Portugal mainland and the 935 adjacent Atlantic region, West Iberia. Tectonics, 15, 641-659.

Ribeiro, A., Kullberg, M.C., Kullberg, J.C., Manupella, G. & Phipps, S. (1990) A review of Alpine tectonics in Portugal: Foreland detachment in basement and cover rocks. Tectonophysics, 184, 357-366.

Rodríguez-Fernández, L. R., López-Olmedo, F., Oliveira, J. T., Medialdea, T., Terrinha, P., Matas, J., et al. (2015). Mapa Geológico de España y Portugal a Escala. 1:1.000.000 (IGME-LNEG).

940 Roest, W.R., Srivastava, S.P. (1991). Kinematics of the plate boundaries between Eurasia, Iberia and Africa in the North Atlantic from the late Cretaceous to the present, Geology, 19, 613-616.





Roque, A. C. F. P. (2007). Tectonostratigrafia do Cenozóico das margens continentais sul e sudoeste portuguesas: um modelo de correlação sismostratigráfica: PhD thesis, Universidade de Lisboa. Faculdade de Ciências, Departamento de Geologia, 310 p.

945 Rosenbaum, G., Lister, G.S. & Duboz, C. (2002). Relative motions of Africa, Iberia and Europe during Alpine orogeny. Tectonophysics, 359,117-129.

Sawyer, D., (2006). Processed multichannel seismic data from the Galicia Bank and Iberia Abyssal Plain, acquired during the R/V Maurice Ewing survey EW9705 (1995) as part of a joint US-German MCS and wide-angle seismic experiment (ISE 97). MGDS. <u>https://doi.org/10.1594/IEDA/500143</u>

950 Shanmugam, G., and Moiola, R.J. (1988). Submarine fans: Characteristics, models, classification, and reservoir potential. Earth-Science Reviews, 24, 6, 383-428. <u>https://doi.org/10.1016/0012-8252(88)90064-5</u>.

Silva, P. G., Roquero, E., López-Recio, M., Huerta, P., & Martínez-Graña, A. M. (2017). Chronology of fluvial terrace sequences for large Atlantic rivers in the Iberian Peninsula (Upper Tagus and Duero
drainage basins, Central Spain). Quaternary Science Reviews, 166, 188-203.

Sinclair, I. K. (1995). Sequence stratigraphic response to Aptian-Albian rifting in conjugate margin basins: A comparison of the Jeanne d'Arc Basin, offshore Newfoundland, and the Porcupine Basin, offshore Ireland, in The Tectonics, Sedimentation and Palaeoceanography of the North Atlantic Ocean, edited by R. A. Scrutton et al., Geol. Soc. Spec. Publ., 90, 29–49.

960 Soares, D.M., Alves, T.M., Terrinha, P., 2012. The breakup sequence and associated lithospheric breakup surface: Their significance in the context of rifted continental margins (West Iberia and Newfoundland margins, North Atlantic). Earth Plan. Sci. Lett. 355, 311-326.

Stampfli, Gérard & Borel, G.D. (2002). A plate tectonic model for the Paleozoic and Mesozoic constrained by dynamic plate boundaries and restored synthetic oceanic isochrons. Earth and Planetary

965 Science Letters. 196. 17-33. <u>https://doi.org/10.1016/S0012-821X(01)00588-X</u>.

Struth, L., Garcia-Castellanos, D., Viaplana-Muzas, M., and Vergés, J. (2019). Drainage network dynamics and knickpoint evolution in the Ebro and Duero basins: From endorheism to exorheism. Geomorphology 327, 554–571.



Struth, L., García-Castellanos, D., Rodríguez-Rodríguez, L., Viaplana-Muzas, M., Vergés, J., and
Jiménez-Díaz, A. (2021). Topographic, lithospheric and lithologic controls on the transient landscape evolution after the opening of internally-drained basins. Modelling the North Iberian Neogene drainage. Bulletin de la Société Géologique de France, 192(1).

Tapponier, P. (1977). Evolution tectonique du système alpin en Méditerranée : poinçonnement et écrasement rigide-plastique. Bulletin de la Société Géologique de France, 29, 437-460.

975 Terrinha P (1998) Structural Geology and Tectonic Evolution of the Algarve Basin, South Portugal. PhD Thesis, Imperial College, London, pp 430.

Terrinha, P., C. Ribeiro, J. C. Kullberg, R. Rocha, and A. Ribeiro (2002). Compression episodes during rifting and faunal isolation in the Algarve Basins, SW Iberia: Journal of Geology, v. 110, p. 101-113.

Terrinha, P., Matias, L., Vicente, J., Duarte, J., Luís, J., Pinheiro, L., Lourenço, N., Diez, S., Rosas, F.,

980 Magalhães, V., Valadares, V., Zitellini, N., Roque, C., Mendez Vítor, L. and MATESPRO Team (2009). Morphotectonics and strain partitioning at the Iberia–Africa plate boundary from multibeam and seismic reflection data, Mar. Geol., 267, 156-174, https://doi.org/ 10.1016/j.margeo.2009.09.012.

Terrinha P. et al. (2019) The Alpine Orogeny in the West and Southwest Iberia Margins. In: Quesada C., Oliveira J. (eds) The Geology of Iberia: A Geodynamic Approach. Regional Geology Reviews. Springer,

985 Cham. http://hdl.handle.net/10174/25763

Torne, M., Pascal, G., Buhl, P., Watts, A.B., and Mauffret, A. (1992). Crustal and velocity structure of the Valencia trough (western Mediterranean), Part I. A combined refraction/ wide-angle reflection and near-vertical reflection study. Tectonophysics, 203, 1–4, 1-20, <u>https://doi.org/10.1016/0040-1951(92)90212-O</u>.

990 Torne, M., Banda, E., Sibuet, J. C., Mendes-Victor, L., Senos, M. L., Long, R., and Watts, A. B. (1995). Iberian Atlantic Margins, IAM_Project Final Scientific Report (JOU-CT92-0177), https://doi.org/10.20350/digitalCSIC/8566.

Torne, M., Banda, E., Fernandez, M. (1996). The Valencia Trough: geological and geophysical constraints on basin formation models. In: Peri-Tethys Memoir 2: Structure and prospects of Alpine Basins and

995 Forelands, Ziegler, P.A., & Horvath, F. (eds). Mém. Mus. Hist. nat., 170:103-128. Paris. ISBN: 2-85653-507-0.





Torne, M., Fernàndez, M., Comas, M.C., Soto, J.I. (2000). Lithospheric structure beneath the Alboran Sea Basin: Results from 3D gravity modeling and tectonic relevance. Journal of Geophysical Research 105 (B2), 3209–3228.

1000 Torne, M., Banda, E., Sibuet, J. C., Mendes-Victor, L., Senos, M. L., Long, R., and Watts, A. B. (2018). Multichannel seismic reflection and wide-angle and refraction data acquisition along the Iberian Atlantic Margins, DIGITAL.CSIC, <u>https://doi.org/10.20350/digitalCSIC/8549</u>.

Torne, M., Jiménez-Munt, I., Negredo, A. M., Fullea, J., Vergés, J., Marzán, I., Alcalde, J., Gómez-Rivas, E., & de la Noceda, C. G. (2023). Advances in the modeling of the Iberian thermal lithosphere and

1005 perspectives on deep geothermal studies. Geothermal Energy, 11(1), 3. <u>https://doi.org/10.1186/s40517-023-00246-6</u>

Torne, M., Alves, T.M., Jiménez-Munt, I., Carvalho, J., Ayala, C., Ramalho, E. C., Gómez, A., Matias, H., Heida, H., Balaguera, A., García-Lobón, J.L., and Vergés, J. (2024). SedDARE-IB: An open access repository of sediment data for Iberia and its continental margins [Dataset]. DIGITAL.CSIC, https://doi.org/10.20350/digitalCSIC/16277, last access: May 2024.

Tucholke, B. E., and J.-C. Sibuet (2007). Leg 210 synthesis: Tectonic, magmatic, and sedimentary evolution of the Newfoundland-Iberia rift, Proc. Ocean Drill. Program Sci. Results, 210, 1–56.

Ubide, T., Wijbrans, J. R., Galé, C., Arranz, E., Lago, M., and Larrea, P. (2014). Age of the Cretaceous alkaline magmatism in northeast Iberia: Implications for the Alpine cycle in the Pyrenees, Tectonics, 22,

1015 1444-1460, <u>https://doi.org/10.1002/2013TC003511</u>.

Vacherat, A., Bonnet, S., & Mouthereau, F. (2018). Drainage reorganization and divide migration induced by the excavation of the Ebro basin (NE Spain). Earth Surface Dynamics, 6(2), 369–387. https://doi.org/10.5194/esurf-6-369-2018.Verati, C., C. Rapaille, G. Féraud, A. Marzoli, H. Bertrand, and N. Youbi (2007). 40Ar/39Ar ages and duration of the Central Atlantic Magmatic Province volcanism in

1020 Morocco and Portugal and its relation to the Triassic–Jurassic boundary: Palaeogeography, Palaeocclimatology, Palaeoecology, v. 244, p. 308–325.

Vera, J.A., Ancochea, A., Calvo Sorando, J.P., Barnolas Cortinas, A., Bea Carredo, F., 2004. Geología de España. ISBN 978-84-7840-546-6, IGME, 884 pp. Madrid.

Vergés, J., and Fernàndez, M. (2006). Ranges and basins in the Iberian Peninsula: their contribution to 1025 the present topography. Geological Society, London, Memoirs, 32(1), 223-234.





Vergés, J., and Fernàndez, M., 2012. Tethys–Atlantic interaction along the Iberia–Africa plate boundary:TheBetic–Riforogenicsystem.Tectonophysics,579,144-172.http://dx.doi.org/10.1016/j.tecto.2012.08.032

Vergés, J., Fernàndez, M., Martínez, A., 2002. The Pyrenean orogen: pre-, syn-, and postcollisional 1030 evolution. Journal of the Virtual Explorer 08, 55–74.

Vergés, J., Kullberg, J.C., Casas-Sainz, A., de Vicente, G., Vítor Duarte, L., Fernàndez, M., Gómez, J.J., Gómez-Pugnaire, M.T., Jabaloy Sánchez, A., López-Gómez, J., Macchiavelli, C., Martín-Algarra, A., Martín-Chivelet, J., Muñoz, J.A., Quesada, C., Terrinha, P., Torné, M., Vegas, R., 2019. An Introduction to the Alpine Cycle in Iberia. In: The Geology of Iberia: A Geodynamic Approach. Regional Geology

1035 Reviews. Springer, Cham. https://doi.org/10.1007/978-3-030-11295-0_1.

Vissers, R.L.M., Meijer, P.Th. (2012). Mesozoic rotation of Iberia: Subduction in the Pyrenees?. Earth-Science Reviews, 110 (1–4), 93-110. <u>https://doi.org/10.1016/j.earscirev.2011.11.001</u>.

Watkinson, M. P. (1989). Triassic to Middle Jurassic sequences from the Lusitanian Basin Portugal, and their equivalents in other North Atlantic margin basins, PhD thesis, Open University, Walton Hall, UK, 200 p

1040 390 p.

Webring, M. (1985). Saki: Semi-automatic Marquardt inversion of gravity and magnetic profiles using Singular Value Decomposition', U. S. Geological Survey Open File-Report 85-122.

Wessel, P., Luis, J.F., Uieda, L., Scharroo, R., Wobbe, F., Smith, W.H.F. & Tian, D. (2019). The Generic Mapping Tools Version 6 [Software]. Geochemistry, Geophysics, Geosystems, 20, 11, 5556-5564.

1045 <u>https://doi.org/10.1029/2019GC008515</u>.

Wilson, R. C. L., R. N. Hiscott, M. G. Willis, and F. M. Gradstein (1989). The Lusitanian basin of westcentral Portugal: Mesozoic and Tertiary tectonic, stratigraphy, and subsidence history, in Extensional Tectonics and Stratigraphy of the North Atlantic Margins, edited by A. J. Tankard, and H. R. Balkwill, AAPG Mem., 40, 341–361.

1050 Wilson, R. C. L., D. S. Sawyer, R. B. Whitmarsh, J. Zerong, and J. Carbonell (1996). Seismic stratigraphy and tectonic history of the Iberia Abyssal Plain, Proc. Ocean Drill. Program Scientific Results, 149, 617– 630.



1060



Wilson, R. C. L., G. Manatschal, and S. Wise (2001). Rifting along non-volcanic passive margins: Stratigraphic and seismic evidence from the Mesozoic successions of the Alps and western Iberia, in Non-

1055 volcanic Continental Margins: A Comparison of Evidence from Land and Sea, edited by R. C. L. Wilson et al., Geol. Soc. Spec. Publ., 187, 429–452.

Zitellini, N., Rovere, M., Terrinha, P., Chierici, F., Matias, L., Mendes, V.L., Corela, C., Ribeiro, A., Córdoba, D., Dañobeitia, J.J., Grácia, E., Bartolomé, R. (2004). Neogene through Quaternary tectonic reactivation of SW Iberia passive margin. Pure and Applied Geophysics, 161, 3, 565-587. https://doi.org/10.1007/s00024-003-2463-4.