Pore-water in marine sediments associated with gas hydrate dissociation 1

2 offshore Lebu, Chile.

3

- Carolina Cárcamo^{1,2}, Iván Vargas-Cordero¹, Francisco Fernandoy¹, Umberta Tinivella³, 4
- 5 Alessandra Rivero¹, Diego López-Acevedo⁴, Joaquim P. Bento⁵, Lucía Villar-Muñoz⁶, Nicole
- 6 Foucher¹, Marion San Juan¹

7

- 8 ¹ Universidad Andres Bello, Facultad de Ingeniería, Quillota 980, Viña del Mar, Chile
- 9 ² Centro de Investigación Marina Quintay. CIMARQ. Facultad de Ciencias de la Vida.
- Universidad Andres Bello, Viña del Mar, Chile. 10
- 11 ³ OGS Istituto Nazionale di Oceanografia e di Geofisica Sperimentale, Borgo Grotta Gigante
- 12 42/C, 34010, Sgonico, Italy.
- ⁴ Universidad de Concepción, Departamento de Oceanografía, Programa COPAS Sur-13
- Austral, Campus Concepción Víctor Lamas 1290, P.O. Box 160-C, Concepción, Chile 14
- ⁵ Escuela de Ciencias del Mar, Pontificia Universidad Católica de Valparaíso, Av. Altamirano 15
- 1480, 2360007 Valparaíso, Chile. 16
- 17 ⁶ GEOMAR Helmholtz Centre for Ocean Research, Wischhofstr. 1-3, 24148 Kiel, Germany.

18

19

37

ABSTRACT

- Gas hydrate occurrences along the Chilean margin has been widely documented, 20
- but the processes associated with fluid escapes originated by gas hydrate 21
- dissociation are yet unknown. Here, we report a morphology growth related to fluid 22
- migration in the continental shelf offshore Lebu (37 °S) by analysing mainly 23
- geochemical features. In this study, oxygen and deuterium stable water isotopes in 24
- pore water were measured. The knowledge was completed by analysing 25
- bathymetric, biological and sedimentological data. From bathymetric interpretation, 26
- a positive relief at 127 m below sea level was recognized, oriented N55°E and 27
- characterised by five peaks. Moreover, enrichment values for $\delta^{18}O$ (from 0.0 to 28
- 1.8‰) and δD (from 0.0 to 5.6‰) were obtained. These are typical values related to 29
- hydrate melting during coring and post-sampling. The evident orientation of the 30
- positive relief could be associated with faults and fractures already reported, which 31
- constitute pathways for fluid migration from deep to shallow zones. Finally, benthic 32
- foraminifera observed in the core sample can be associated with cold seep areas. 33
- Based on theoretical modelling, we conclude that the positive relief corresponds to 34
- mud growing processes related to gas hydrates dissociation and represents a key 35
- area to investigate fluid migration processes. 36
 - **Keywords**: gas hydrate, stable isotopes, pore water, mud growing, fluid migration

38 1. Introduction

58

59

60

61

62

63

64

65 66

67

68

69

70

71

72

73 74

75

76

77

78 79

80

81

82

Morphological features associated with fluid escapes along continental margins (e.g. 39 mud volcanoes, mud mounds, pockmarks and seeps) have been reported worldwide 40 (e.g. Van Rensbergen et al., 2002; Loncke et al., 2004; Hovland et al., 2005; 41 42 Lykousis et al., 2009; Chen et al., 2010). Fluid escapes can be formed mainly by microbial and thermogenic methane gas and water. The gas can give place to gas 43 hydrate formation in marine sediments if pressure and temperature conditions are 44 adequate (Sloan, 1998), in which the gas is trapped in a lattice of water molecules. 45 Along the continental margins gas hydrates occur naturally in gas hydrate stability 46 zone (GHSZ), at ocean water depths greater than 300–500 m with low temperature, 47 high pressure and adequate amounts of sedimentary organic carbon (2 to 3.5%), 48 wherever enough methane is present. Moreover, the salinity, gas composition, 49 geological structure, fluid migration and pore space of marine sediments are factors 50 influencing gas hydrate formation (Ginsburg and Soloviev, 1998; Fehn et al., 2000; 51 Dickens, 2001). Gas hydrate occurrences along the Chilean margin are distributed 52 from 33 to 57°S (Bangs et al., 1993; Froelich et al., 1995; Morales, 2003; 53 Grevemever et al., 2003; Rodrigo et al., 2009; Vargas-Cordero et al., 2010, 2010a, 54 2016, 2017; Villar-Muñoz et al., 2014, 2018, 2019). Several studies have 55 documented fluid escapes related to gas hydrate dissociation through faults and 56 fractures (e.g., Yin et al., 2003; Thatcher et al., 2013). 57

Identification of areas where gas hydrate dissociation processes are occurring play an important role because allow us to map shallow fluid escapes zones, in which the methane, known as a potent greenhouse gas (IPCC, 2014), can contribute to: a) increase the temperature and take part in the global warming; b) change the physicochemical conditions of the seawater; c) affect the marine microfaunal diversity pattern; and d) affect the nucleation and rupture propagation of earthquakes (Sibson, 1973; Rathburn et al., 2003; Thatcher et al., 2013; Ruppel and Kessler, 2017). Among others, common techniques often used to recognize such processes are: biological, geochemical and geophysical analyses. Biological indicators as benthic foraminifera, bivalve shells and microbial communities have been related with fluid escapes (Sen Gupta and Aharon, 1994; Torres et al., 2003; Reed et al., 2002; Chen et al., 2007; Karstens et al., 2018). For example, foraminiferal taxa reported worldwide that include Uvigerina, Bolivina, Chilostomella, Globobulimina, Quinqueloculina, and Nonionella can be related with cold seep occurrences and methane presence, which can live in such conditions of organic-rich and reducing environment where a high food availability attract them (Bernhard et al., 2000; Rathburn et al., 2000; Hill et al., 2003). Moreover, enriched stable water isotope values have been measured from pore water in marine sediments. Tomaru et al., (2006), Hesse (2003) and Kvenvolden and Kastner (1990) reported in extensive articles several cases of enriched stable water isotope values from different regions related to gas hydrate dissociation, including the Chilean coast. The reported values for $\delta^{18}O$ and δD reaches up to 3% and 10%, respectively. Finally, geophysical studies have allowed identifying morphologies associated with fluid escapes by using bathymetric, backscatter and high-resolution images (Sager et al., 2003; Loncke et al., 2004; Tinivella et al., 2007). Besides, well and seismic data

interpretations allowed to identify an active structural domain offshore Arauco basin 83 (Melnick and Echtler, 2006; Melnick, 2006a). During the depositional history of 84 Arauco Basin, numerous tectonic phases have been recognized, including 85 subsidence and uplift episodes that gave place to accretion and erosion of the prism 86 (Bangs and Cande, 1997; Lohrmann, 2002). Cretaceous-Plio-Pleistocene marine 87 88 and continental sequences configure a cyclic sedimentary complex. The sedimentary sequences are composed by alternating of marine and continental 89 deposits. From base to top, these are: Quiriquina (Biró-Bagóczky, 1982), Pilpilco, 90 Curanilahue, Boca Lebu, Trihueco, Millongue, Ranguil, Tubul and Arauco formations 91 (Pineda, 1983; Viyetes et al., 1993; Muñoz-Cristi, 1956; Muñoz-Cristi, 1968). The 92 Nahuelbuta Range is composed by Carboniferous-Permian granitoid (Coastal 93 Batholith) intruding the Paleozoic-Mesozoic metamorphic rocks. Moreover, gas and 94 carbon reservoirs have been identified along the Arauco basin (Mordojovich, 1974; 95 González, 1989). 96

This study aims at characterizing a positive relief identified in order to understand its origin by using geochemical, sedimentological and bathymetric data. The study area is located on the continental shelf, ~150 meters below sea level (mbsl) and includes part of the Arauco basin (Fig. 1).

101

102

103

2. Data and Methods

2.1 Data

- In the framework of the project entitled "Identification and quantification of gas 104 105 emanations associated with gas hydrates (FONDECYT 11140214)", sedimentological, geochemical and bathymetric studies offshore Lebu were 106 performed (Fig. 1). In 2016 and 2017 two marine campaigns on board R/V Kay Kay 107 Il were carried out collecting bathymetric data, seawater samples and marine 108 sediments. 109
- Marine sediment samples were recovered using a gravity corer (diameter equal to 9 cm) at around 127 mbsl, and it drilled as deep as 240 cm into marine sediments (core GC-02). The core was collected at the northern of the positive relief (near 100 m) close to 73°44′25″W-37°36′10″S (Fig. 2) and then it was divided into four sections of 60 cm long (S01, S02, S03, S04). Each part of the core was frozen on board and later analysed at the Sedimentology Laboratory, University of Andres Bello (Viña del Mar, Chile).
- The water samples were collected by Niskin bottles at five depths (0 m, 10 m, 20 m, 50 m and seafloor) and temperature, conductivity, dissolved oxygen and pH were determined with the multiparameter Meter model IP67. These parameters were measured at the two ends of the identified lineament, i.e., the first station located to the south and the second one to the north (Fig. 2). The measurements were obtained in the vicinity of relief to evaluate the relationships between marine sediments and the water column in presence of gas hydrate.

2.2 Methods

- The procedure is based on a multi- and interdisciplinary approach to completely
- characterize the system, by using field and laboratory data, theory and modelling.
- The strategy includes: a) bathymetric data processing and b) sedimentological,
- 128 physical-chemical, geochemical and biological analyses of seawater and marine
- sediment samples.
- Bathymetric and sound velocity data were acquired using a multihaz Reson SeaBat
- 131 7125 echosounder (400 kHz, 0.5° x 1°), an SVP90 probe, and an AML
- Oceanographic Model Minos X sound velocity profiler. Preliminary processing was
- performed on board using a PDS2000 commercial software, which allows correcting
- bathymetric data in real time using the SVP90, AML information and ship motions
- 135 (pitch, roll, yaw and heave). The bathymetric data processing was performed using
- the open-source MB-System software (Caress and Chayes, 2017). In this step,
- bathymetric data were converted in MB-System format to attenuate tide and
- scattering effects. In the first step, bathymetric grids were created with nearest
- neighbour interpolation algorithm, using the open-source software Generic Mapping
- Tools (GMT, Wessel et al., 2013). The algorithm builds GRID values in depth
- 141 rectangular distributed, in which each node value corresponds to the weighted
- average of SAMPLES around a 5 m search circle. The selected grid was configured
- with a spatial resolution of 1 m. Finally, a median filter of 5 m width was applied to
- 144 smooth the grid.
- Grain size analysis includes sieving method where sediments pass (by agitation)
- through meshes; in our case, 50 g of sediment samples were sieved by using the
- following mesh sizes: 60, 80, 120 and 230. The pipette method was adopted in order
- to separate clay and silt fractions by selecting 15 g of mud sample. Statistical
- parameters were calculated in agreement with reported formulas (Folk and Ward,
- 150 1957; Carver, 1971; Scasso and Limarino, 1997).
- 151 Seawater physical-chemical properties (temperature, pH, salinity and dissolved
- oxygen) in the proximity of the positive relief were obtained using the multiparameter
- Meter (IP67, model 8602). The multiparameter Meter has different types of probes
- or electrodes, which must be selected according to the required function to obtain
- accurate measurements. The temperature was measured in Celsius degree, with an
- accuracy of ±0.5°C, while pH was directly related to the ratio of the concentrations
- of hydrogen ions [H⁺] and hydroxyl [OH] (Cabo, 1978) with an accuracy of ±0.1.
- Salinity was obtained from the conductivity, which depends on the number of
- dissolved ions per unit volume and the mobility of the ions; the accuracy is ±0.1.
- Finally, dissolved oxygen can be measured both in % and in mg/L, with an accuracy
- of ±3%; in our case, it was expressed in %.
- The core was cut in sections of 10 cm long, and then the main physical-chemical
- parameters were measured including water content (%), porosity (Φ), the content of
- solid material per unit volume, expressed as apparent density (p; Salamanca and
- Jara, 2003) and total organic carbon (TOC). Finally, the samples were dried in a
- forced air oven at 60°C for 36 hours and in a desiccator for 30 minutes.

- TOC content was measured by gravimetric determination of weight loss through the
- loss-on-ignition method (Byers et al., 1978; Luczak et al., 1997). In our case, 2 g of
- dry sediment sample was calcined in a muffle at 500 °C for 5 hours and then it was
- placed in a desiccator for 30 minutes until to register constant weight to reduce the
- 171 associated error.
- For the foraminifera extraction, the corer was cut into sections of 15 cm from which
- 50 g of material was extracted, which was washed, dried and sieved, 120 and 230
- sieves were used. The species were selected under binocular magnification, being
- deposited in Petri dishes separated by the group for their later identification. The
- general morphological features of the specimens were classified using the Atlas of
- 177 Benthic Foraminifera (Hobourn et al., 2013) and the genus was identified based on
- the study of Chilean material (e.g. Figueroa et al., 2005).
- 179 Pore water from the core was extracted using an ACME lysimeter (0.2 µm) to
- analyse oxygen and deuterium stable water isotopes. The pore water extraction
- procedure includes: a) corer cutting in sections of 5 cm long; b) centrifugation; c)
- pore water extraction by using Rhizon MOM with pore sizes ranging from 0.12 to
- 183 0.18 µm; and d) stable water isotope determination by Cavity Ring-Down
- Spectroscopy (CRDS) method at the Laboratorio de Análisis Isotópico (LAI) at the
- 185 Universidad Andrés Bello (Viña del Mar, Chile).
- Oxygen and deuterium water isotope analyses were evaluated using in-house
- standards LIMS (Coplen and Wassenaar, 2015) and normalized to the VSMOW-
- SLAP scale and reported as δ -values for oxygen ($\delta^{18}O$) and deuterium (δD). Each
- sample was measured at least twice in different days. For each measurement,
- 190 samples were analysed for five consecutive times. Results are accepted if the
- standard deviation of every single run (composed of five repetitions) is <1% for δD
- and <0.1% for δ^{18} O. Thereafter, the accepted stable water isotope value of a sample
- is the average of the (at least) two different valid measurements within the range of
- the previously explained standard deviation.

196

- 197 From bathymetric data, a positive relief located at 127 mbsl with orientation N55°E
- was recognised. The relief shows an average elevation of about 6 m above the
- seafloor, an extension of 410 m length and a width of 50 m reaching an area of
- 200 14640 m² (Fig. 2). Five peaks ranging from 3 to 9 m high along the relief were
- 201 observed.

3. Results

- 202 Grain size analysis shows constant values with depth. The average grain size
- 203 corresponds to sandy mud textural group. Silt-size reaches 60% of the total volume
- 204 (Fig. 3). Physical-chemical parameter distributions of core GC-02 are detailed in
- Table 1. A slightly variation of water content (W) ranging from 38.6 to 46.3 %
- 206 (average equal to 43.1%), porosity (φ) ranging from 62.7 to 69.7 % (average equal
- to 66.9%) and apparent density (ρ) ranging from 1.5 to 1.7 g/cm³ (average equal to
- 1.6 g/cm³) were detected. TOC values show a variable trend with a maximum value

equal to 8.7% of total volume located at 2.2 m, while the minimum value is equal to

5.1% of total volume detected at 0.4 m (Fig. 4). Note, as expected, an opposite trend

- 211 distribution was recognized between porosity and apparent density.
- 212 Pore stable water isotope analysis of the marine sediment core shows positive
- values ranging from 0.0 up to +1.8% for of $\delta^{18}O$ and 5.6% for δD , respectively (Fig.
- 5). Stable water isotope δ -values show a positive trend (enrichment) towards the
- bottom of the sediment core, with values close to 0 at the top in the sediment-
- seawater interface, and a restricted variability for all samples analysed (Std. Dev.
- 0.33 and 0.95 for $\delta^{18}O$ and δD , respectively). It was noticed that no negative values
- were found along the core.
- 219 Benthic foraminiferal accumulations were found in shallower levels of the core (0-60
- 220 cm) showing globose and elongated morphologies. The following genera and
- species of opportunistic foraminifera were identified: Globobulimina sp., Bolivina
- 222 plicata, Anomalinoides sp., Uvigerina peregrina, Oridorsalis tener and
- 223 Quinqueloculina vulgaris (Fig. 6).
- Respect to the properties of the water column, temperature range from 12 to 14 °C
- in seawater samples, registering maximum values in correspondence of shallower
- levels, while minimum values were found in deeper levels. Salinity and dissolved
- oxygen show a similar trend with maximum values equal to 33% and 60% located
- at 20 mbsl, respectively. Minimum values of salinity (31 %) and dissolved oxygen
- 229 (66.2%) were measured in station 1 (see Fig. 2 for location) at 0.6 mbsl. pH values
- 230 range from 7.5 to 8.1.

231

232

4. Discussion and conclusion

233 The stable water isotope composition of pore water represents strong evidence of gas-hydrate dissociation. Figure 5a shows the stable water isotope profile of the 234 entire core, showing a clear increase with depth, with values close to 0% at the 235 236 seawater-sediment interface to positive values at the bottom of the core (1.8% for 237 $\delta^{18}O$ and 5.6% for δD). According to observational data for similar latitudes and modelled surface water stable isotope composition for this ocean region, shallow 238 water should have a slightly negative isotope composition (\sim -0.2 to -0.5% δ^{18} O) 239 (Schmidt et al., 1999; LeGrande and Schmidt, 2006), which are related to the 240 transport of Subantarctic Waters through the Humboldt Current System along the 241 Chilean coast (Silva et al., 2009). The given negative values are mainly influenced 242 by the mix of oceanic and depleted meltwater from the Antarctic Ice Sheets (Sharp, 243 244 2007). Therefore, the observed trend shows the influence of seawater mixing on the top and a different source at the bottom of the core. Positive values of meteoric 245 246 waters are mostly associated with high evaporation rates, which must be discarded in the context of this investigation. Positive δ^{18} O values have been reported for clay 247 minerals dewatering; however, in this case, a δD depletion rather than enrichment 248 249 is expected (Hesse, 2003). Nonetheless, the co-isotope relationship (Fig. 5b) of our samples shows that pore waters stable water composition have a strong ($r^2=0.8$) 250

positive correlation (i.e. simultaneous enrichment of δ^{18} O and δ D). Additionally, the 251 meteoric origin of the pore water can be rejected as shown in Fig. 5c, as pore waters 252 fall away from the Global Meteoric Water Line (GMWL), which defines the 253 fractionation processes during the hydrological cycle (Craig, 1961). Stable water 254 isotope enrichment of pore has been related to hydrate melting during coring and 255 post-sampling (Hesse, 2003; Tomaru et al., 2006), which are preferentially enriched 256 by heavy stable water isotope. Finally, these results are in agreement with values 257 reported by Rivera, (2018) for three sediment cores on this relief. 258

259

260

261

262

263

264

265

266

267

268

269270

271

272273

274

275276

277

278279

280

281

282

283

284

285

286 287

288

289

290

291292

293

294

The infaunal foraminifera, found in the shallower sediment samples (e.g. Bolivina Globobulimina and Uvigerina), could be associated with modern cold seeps, since they can metabolize seeping methane, directly or indirectly exploiting the available geochemical energy source (Jones, 2014). In fact, several authors reported these genera over the continental margins of California, Japan and Mexico (Bernhard et al., 2000; Rathburn et al., 2000; Hill et al., 2003), where benthic communities were identified living over seepage areas. Besides, benthic foraminifera is associated with high organic content ambient, low oxygen conditions and cold seep occurrences (Hill et al., 2003; Rathburn et al. 2000).

In the study area across the continental slope zone, gas phases concentrations were estimated by Vargas-Cordero et al. (2010a), reporting 15% of total volume for hydrates and 0.2% of total volume for free gas. Several studies argue that lateral fluid migration can occur from deep levels through faults and fractures canalising fluids and giving place to mud mounds and mud volcanoes (e.g. Yin et al., 2003; Thatcher et al., 2013). Other researches in our study area have reported faults extending wards offshore zones, in particular, the Santa María fault shows a similar orientation (N55°E) than the documented relief in this study (Melnick et al., 2009; Vargas-Cordero et al., 2011; Becerra et al., 2013). Moreover, gas accumulations can reach shallow areas because the base of gas hydrate stability zone (GHSZ) can be very shallow in the continental shelf, as indicated by theoretical modelling. In fact, in order to understand where the gas hydrate is stable versus seawater depth, the theoretical base of the GHSZ was calculated assuming a geothermal gradient of 30 °C/km (in agreement with Vargas-Cordero et al., 2010a) and a mixture of 95% of methane and 5% of ethane (in agreement with measures at ODP Site 1235, Mix et al., 2003). The theoretical base of the GHSZ is calculated as the intersection between the hydrate stability curve and the temperature/pressure curve in the sediments (i.e., Tinivella and Giustiniani, 2013). The first curve is evaluated by using the Sloan (1998) equations, which are used to model a mixture of gases in freshwater. Then, Dickens and Quinby-Hunt (1994) equations are used to shift the freshwater hydrate curve due to the effect of the water salinity, in our case equal to 3.5% (Vargas-Cordero et al., 2017). The second curve is evaluated considering the water density equal to 1040 kg/m³, in agreement with Vargas-Cordero et al. (2017). It is crucial to notice that in our study area the presence of the hydrate and the free gas has been detected by seismic data, confirming that this area is characterised by relevant upward fluid flow (Vargas-Cordero et al., 2010a; Vargas-Cordero et al., 2011). Fig. 7 reported the main geological features, including the seismic indicator

of the transition between the gas hydrate and free gas zones, the so-called bottom simulating reflector (BSR), detected in a seismic line located nearby the relief.

Fig. 8 shows the theoretical base of GHSZ reaches the seafloor at a seawater depth 297 of about 400 m; so, at shallower seawater depth the hydrate is not stable and only 298 299 free gas can be present. Note that in our study area the continental shelf is narrow (15 km width) favouring that fluids associated with gas hydrate dissociation and gas 300 accumulations can migrate to shallow areas from the base of GHSZ. It is important 301 to notice that in other areas at higher latitudes, an extent reduction of the GHSZ, was 302 observed due to the warming over the last 20,000 years (i.e. Westbrook et al., 2009; 303 Thatcher et al., 2013). To verify a similar trend in our study area, we modelled the 304 305 theoretical base of the GHSZ supposing past temperature conditions reported by paleoclimatic reconstruction studies (Kim et al., 2002; Lamy and Kayser, 2009), i.e. 306 a decrease of the seawater bottom temperature of 1 °C, 2 °C, 3 °C, 4 °C, and 5°C 307 (Fig. 8). The other parameters necessary to evaluate the hydrate stability 308 (geothermal gradient, water depth and gas composition) are supposed unvaried. 309 The modelling indicates that the origin of the mud structures analysed in this paper 310 can be probably related to hydrate dissociation caused by the increase of seawater 311 bottom temperature in the past, even if additional measurements should be 312 necessary to validate our hypothesis. 313

Grain size results can be associated with hydrodynamic conditions, in which mud and sand could be related to coastal and beach systems, fluvial or deltaic deposits (Mordojovich, 1981). Slightly vertical variations allow us to define a relationship between physical-chemical parameters (W, φ, ρ and TOC) and grain sizes results. Studies reported by Pineda (2009) argue that clay and silt presence in marine sediments are capable of retaining retain organic wastes increasing TOC values. The values ranging from 0.5 to 10% reported by Pineda (2009) are in agreement with the values presented in this study. Then, TOC values, sediment types and grain sizes confirm that the geological context is compatible with the gas hydrate formation (i.e., White et al., 2009; Hyodo et al., 2013).

314

315

316317

318

319 320

321

322323

337

338

The results from seawater analysis show typical values of temperature, salinity, 324 325 dissolved oxygen and pH, which are associated with seawater masses. The temperature in the seawater column increases in shallow levels, whereas it 326 decreases in deep levels. An opposite trend regarding salinity and dissolved oxygen 327 values were recognized; in effect, when the oxygen solubility decreases, the 328 temperature and salinity increases (Cabo, 1978). pH values ranging from 7.4 to 8.4 329 can be associated with seawater alkalinity. Higher values often are detected on the 330 331 seawater surface (Cabo, 1978). No relationships were found between seawater physical-chemical parameters and our conclusion, which can be explained due to: 332 333 a) discrete data collected (e.g. five seawater samples were collected in a column of 130 m) or b) upwelling and downwelling processes reported in this area (Parada et 334 al., 2012) could give place to water mass exchange preventing to observe significant 335 336 variations.

In conclusion, our results indicate that the positive relief could be associated with mud mound growing by fluid flux supply, which could be canalised through faults and

- fractures, predicted by our analysis and detected by seismic data (Vargas Cordero
- et al., 2011). Moreover, δ^{18} O and δ D enrichment of pore water, related to gas hydrate
- melting and dissociation, actively support this observation. Additionally, Bolivina,
- 342 Uvigerina and Globobulimina genera found in shallow sediments support our
- conclusions. Based on our static modelling, these fluids related to gas hydrates
- dissociation (a mix of freshwater, mud and gas) might migrate from deeper to
- 345 shallower depths, reaching shallow sediments and giving place to mud mound
- 346 growing.

348

Acknowledgements

- We are grateful to CONICYT (Fondecyt de Iniciación N°11140216), which partially
- supported this work. The authors are grateful to Michela Giustiniani for constructive
- discussions and useful comments. Special thanks to Mauricio and Daniel from the
- palaeontology laboratory (UNAB Viña del Mar), who helped us with the foraminifera
- 353 identification.

354

355

References

- Bangs, N. L. and Cande, S. C.: Episodic development of a convergent margin
- inferred from structures and processes along the southern Chile margin, Tectonics.
- 358 16 (3), 489 503, 1997.

359

- Bangs, N. L., Sawyer, D. S., and Golovchenko, X.: Free gas at the base of the gas
- 361 hydrate zone in the vicinity of the Chile triple junction, Geology, 21(10), 905-908,
- 362 1993.

363

- Becerra, J., Contreras-Reyes, E., and Arriagada, C.: Seismic structure and tectonics
- of the southern Arauco Basin, south-central Chile (~38S), Tectonophysics, 592, 53-
- 366 66, 2013.

367

- Bernhard, J. M., Buck, K. R., Farmer, M. A., and Bowser, S. S.: The Santa Barbara
- 369 Basin is a symbiosis oasis. Nature, 403, 77-80, 2000.

370

- 371 Biró-Bagóczky, L.: Revisión y redefinición de los estratos de Quinquina,
- Campaniano-Maestrichtiano, en su localidad tipo, en la Isla Quinquina, 36°37' Lat.
- 373 Sur. Chile, Sudamérica. Actas III Congreso Geológico Chileno, tomo I(A), 29-64,
- 374 1982.

- Byers S., Mills, E. & Stewart, P.: A comparison of methods of determining organic
- carbon in marine sediments, with suggestions for a standard method, Hidrobiología,
- 378 58(1), 43-47, 1978.
- Cabo, F.: Oceanografía, biología marina y pesca, Editorial Paraninfo S.A., Madrid,
- 380 España, 1978.

- Caress, D. W. and Chayes, D. N.: MB-System (versión 5.5.2298), Mapping the
- seafloor, http://www.ldeo.columbia.edu/MB-System/html/mbsystem_home.html,
- 383 2017.

Carver, R. E.: Procedures in Sedimentary Petrology, Wiley-Interscience, 1971.

386

- Chen, Y., Matsumoto, R., Paull, C. K., Ussler III, W., Lorenson, T., Hart, P., and
- 388 Winters, W.: Methane-derived authigenic carbonates from the northern Gulf of
- Mexico—MD02 Cruise, Journal of Geochemical Exploration, 95(1-3), 1-15, 2007.

390

- 391 Chen, S. C., Hsu, S. K., Tsai, C. H., Ku, C. Y., Yeh, Y. C., and Wang, Y.: Gas
- seepage, pockmarks and mud volcanoes in the near shore of SW Taiwan, Marine
- 393 Geophysical Researches, 31(1-2), 133-147, 2010.

394

- Coplen, T., and Wassenaar, L.: LIMS for Lasers 2015 for achieving long-term
- accuracy and precision of δ^2 H, δ^{17} O, and δ^{18} O of waters using laser absorption
- spectrometry, rapid communications in mass spectrometry, 29, 2122-2130,
- 398 10.1002/rcm.7372, 2015.

399

- 400 Craig, H.: Isotopic variations in meteoric waters, Science, 133, 1702-1703, doi:
- 401 10.1126/science.133.3465.1702, 1961.

402

- Dickens, G.: On the fate of past gas: What happens to methane released from a
- 404 bacterially mediated gas hydrate capacitor?. Geochemistry, Geophysics,
- 405 Geosystems, 2(1), 2001.

406

- 407 Dickens, G.R., Quinby-Hunt, M.S.: Methane hydrate stability in seawater.
- 408 Geophysical Research Letters, 21, 2115–2118, 1994.

409

- 410 Fehn, U., Snyder, G., and Egeberg, P. K.: Dating of pore waters with 129I: relevance
- 411 for the origin of marine gas hydrates. *Science*, 289(5488), 2332-2335, 2000.

412

- 413 Figueroa, Sylvia, Marchant, Margarita, Giglio, Susana, & Ramírez, Myriam.:
- Foraminíferos bentónicos rotalinidos del centro sur de Chile (36°S 44°S). Gayana
- 415 (Concepción), 69(2), 329-363, https://dx.doi.org/10.4067/S0717-
- 416 65382005000200013, 2005.

417

- Folk, R.L., and Ward, W.C.: A Study in the Significance of Grain-Size Parameters,
- Journal of Sedimentary Petrology, 27, 3-26, 1957.

420

- 421 Froelich, P. N., Kvenvolden, K. A., Torres, M. E., Waseda, A., Didyk, B. M., and
- Lorenson, T. D.: Geochemical evidence for gas hydrate in sediment near the Chile
- 423 Triple Junction, 1995.

424

- Ginsburg, G. D., and Soloviev, V. A.: Submarine gas hydrates, St Petersburg:
- VNIIOkeangeologia, 215 pp, 1998.

- González, E.: Hydrocarbon Resources in the Coastal Zone of Chile, Geology of the
- 429 Andes and its relation to hydrocarbon and mineral resources, Earth Science
- Series, 11, 383-404. Circum-Pacific Council for Energy and Mineral Resources.
- 431 Houston, Texas, 1989.

- Grevemeyer, I., Diaz-Naveas, J. L., Ranero, C. R., and Villinger, H. W.: Heat flow
- over the descending Nazca plate in central Chile, 32 S to 41 S: Observations from
- ODP Leg 202 and the occurrence of natural gas hydrates, Earth and Planetary
- 436 Science Letters, 213(3-4), 285-298, 2003.

437

- Hesse, R.: Pore water anomalies of submarine gas-hydrate zones as tool to assess
- 439 hydrate abundance and distribution in the subsurface: What have we learned in the
- 440 past decade?, Earth-Science Reviews, 61, 149-179, doi: 10.1016/S0012-
- 441 8252(02)00117-4, 2003.

442

- Hill, T. M., Kennett, J. P., and Spero, H. J.: Foraminifera as indicators of methane-
- rich environments: A study of modern methane seeps in Santa Barbara Channel,
- California, Marine Micropaleontology, 49(1-2), 123-138, 2003.

446

- Holbourn, A., Andrew S.H., and MacLeod N.: Atlas of benthic foraminifera. John
- 448 Wiley & Sons, Ltd., Publication, 2013.

449

- Hovland, M., Svensen, H., Forsberg, C. F., Johansen, H., Fichler, C., Fosså, J. H.,
- and Rueslåtten, H.: Complex pockmarks with carbonate-ridges off mid-Norway:
- 452 products of sediment degassing, Marine Geology, 218(1-4), 191-206, 2005.

453

- Hyodo, M., Yoneda, J., Yoshimoto, N., and Nakata, Y.: Mechanical and dissociation
- properties of methane hydrate-bearing sand in deep seabed. Soils and Foundations,
- 456 53(2), 299-314, doi:10.1016/j.sandf.2013.02.010, 2013

457

- 458 IPCC.: Contribution of Working Groups I, II and III to the Fifth Assessment Report of
- 459 the Intergovernmental Panel on Climate Change. In Climate Change 2014:
- Synthesis Report; Pachauri, R.K., Meyer, L.A., Eds.; IPCC: Geneva, Switzerland,
- 461 pp. 1–151. ISBN 978-92-9169-143-2, 2014.

462

- Jones, R.W.: Foraminifera and their Applications, Cambridge University Press,
- 464 2014.

465

- Karstens, J., Haflidason, H., Becker, L. W., Berndt, C., Rüpke, L., Planke, S., and
- Mienert, J.: Glacigenic sedimentation pulses triggered post-glacial gas hydrate
- dissociation, Nature Communications, 9(1), 635, 2018.

469

- Kim, J. H., Schneider, R. R., Hebbeln, D., Müller, P. J., and Wefer, G.: Last deglacial
- sea-surface temperature evolution in the Southeast Pacific compared to climate
- changes on the South American continent, Quaternary Science Reviews, 21(18),
- 473 2085-2097, 2002.

- Kvenvolden, K. A., and Kastner, M.: Gas hydrates of the Peruvian outer continental
- 476 margin, Proceedings of the Ocean Drilling Program, Scientific Results, 112, 515-
- 477 526, 1990.

- Lamy, F., and Kaiser, J.: Glacial to Holocene paleoceanographic and continental
- paleoclimate reconstructions based on ODP Site 1233/GeoB 3313 off southern
- Chile, In Past Climate Variability in South America and Surrounding Regions, 129-
- 482 156, 2009.

483

- LeGrande, A.N., and Schmidt, G.A.: Global gridded data set of the oxygen isotopic
- composition in seawater, Geophys. Res. Lett., 33, L12604,
- 486 doi:10.1029/2006GL026011, 2006.

487

- Lohrmann, J.: Identification of Parameters Controlling the Accretive and Tectonically
- 489 Erosive Mass Transfer Mode at the South Central and North Chilean Forearc
- 490 Using Scaled 2D Sandbox Experiments, PhD Thesis, 2002.

491

- Loncke, L., Mascle, J., and Parties, F. S.: Mud volcanoes, gas chimneys,
- 493 pockmarks and mounds in the Nile deep-sea fan (Eastern Mediterranean):
- 494 geophysical evidences, Marine and petroleum geology, 21(6), 669-689, 2004.

495

- Luczak C., Janquin M., and A Kupka, A.: Simple standard procedure for the routine
- determination of organic matter in marine sediment, Hidrobiología, 345, 87-94, 1997.

498

- Lykousis, V., Alexandri, S., Woodside, J., De Lange, G., Dählmann, A., Perissoratis,
- 500 C., and Rousakis, G.: Mud volcanoes and gas hydrates in the Anaximander
- mountains (Eastern Mediterranean Sea), Marine and Petroleum Geology, 26(6),
- 502 854-872, 2009.

503

- Melnick, D., and Echtler, H.: Inversion of forearc basins in southcentral Chile caused
- by rapid glacial age trench fill, Geology, 34(9), 709-712, 2006.

506

- Melnick, D., Bookhagen, B., Echtler, H. P., Strecker, M. R.: Coastal deformation and
- 508 great subduction earthquakes, Isla Santa María, Chile (37 S), Geological Society of
- 509 America Bulletin, 118(11-12), 1463-1480, doi: https://doi.org/10.1130/B25865.1,
- 510 2006a.

511

- Melnick, D., Bookhagen, B., Strecker, M. R., & Echtler, H. P.: Segmentation of
- 513 megathrust rupture zones from fore-arc deformation patterns over hundreds to
- 514 millions of years, Arauco peninsula, Chile, Journal of Geophysical Research: Solid
- 515 Earth, 114(B1), 2009.

- 517 Mix, A.C., Tiedemann, R., Blum, P., et al., 2003. Proc. ODP, Init. Repts., 202:
- College Station, TX (Ocean Drilling Program). doi:10.2973/odp.proc.ir.202, 2003.
- Morales, G.: Methane hydrates in the Chilean continental margin, Electronic Journal
- of Biotechnology, 6(2), 80-84, doi: 10.4067/S0717-34582003000200002, 2003.

- Mordojovich, C.: Geology of a Part of the Pacific Margin of Chile, The Geology of
- 522 Continental Margins, 591–598, 1974.

- Mordojovich, C.: Sedimentary basins of the Chilean Pacific offshore, Energy
- Resources of the Pacific Region, American Association of Petroleum Geo, 2, 63-82,
- 526 1981.

527

528 Muñoz-Cristi, J.: Geological Society of America Memoirs, Chile, 187-215, 1956.

529

- Muñoz Cristi, J.: Contribución al conocimiento geológico de la región situada al Sur
- de Arauco y partición del material volcánico en los sedimentos Eocenos en el
- Terciario de Arauco (G. Cecioni Ed), Ed. Andrés Bello, Santiago, 63-94, 1968.

533

- Parada, C., Colas, F., Soto-Mendoza, S., and Castro, L.: Effects of seasonal
- variability in across-and alongshore transport of anchoveta (Engraulis ringens)
- larvae on model-based pre-recruitment indices off central Chile, Progress in
- 537 Oceanography, 92, 192-205, 2012.

538

- Pineda, V.: Evolución Paleogeográfica de la Península de Arauco durante el
- 540 Cretácico Superior Terciario, Tesis de grado para optar al título de geólogo.
- 541 Universidad de Concepción, Chile, 1983.

542

- Pineda, V.: Granulometría y geoquímica de los sedimentos marinos en el área
- comprendida entre el seno de Reloncaví y golfo Corcovado, Chile, Crucero CIMAR
 - 10 fiordos, Revista ciencia y tecnología del mar, 32 (1), 27-47, 2009.

545 546

- Rathburn, A. E., Levin, L. A., Held, Z., and Lohmann, K. C.: Benthic foraminifera
- associated with cold methane seeps on the northern California margin: Ecology and
- stable isotopic composition, Marine Micropaleontology, 38(3-4), 247-266, 2000.

550

- Rathburn, A. E., Pérez, M. E., Martin, J. B., Day, S. A., Mahn, C., Gieskes, J., ...
- Bahls, A.: Relationships between the distribution and stable isotopic composition of
- living benthic foraminifera and cold methane seep biogeochemistry in Monterey Bay,
- 554 California. Geochemistry, Geophysics, Geosystems, 4(12),
- 555 doi:10.1029/2003gc000595, 2003.

556

- Reed, D. W., Fujita, Y., Delwiche, M. E., Blackwelder, D. B., Sheridan, P. P., Uchida,
- T., and Colwell, F. S.: Microbial communities from methane hydrate-bearing deep
- marine sediments in a forearc basin, Applied and Environmental Microbiology, 68(8),
- 560 3759-3770, 2002.

561

- Rivero, A.: Génesis y procesos asociados a anomalía batimétrica positiva en la zona
- de offshore de Lebu (37° 36' 20" S y 73° 44' 30" W), Thesis, 2018.

- Rodrigo, C., González-Fernández, A., and Vera, E.: Variability of the bottom-
- simulating reflector (BSR) and its association with tectonic structures in the Chilean

- 567 margin between Arauco Gulf (37 S) and Valdivia (40 S), Marine Geophysical Researches, 30(1), 1-19, 2009.
- Ruppel, C. D., and Kessler, J. D.: The interaction of climate change and methane hydrates. Reviews of Geophysics, 55(1), 126-168, 2017.

572

576

580

590

593

597

602

605

- 573 Sager, W. W., MacDonald, I. R., and Hou, R.: Geophysical signatures of mud 574 mounds at hydrocarbon seeps on the Louisiana continental slope, northern Gulf of 575 Mexico, Marine Geology, 198(1-2), 97-132, 2003.
- 577 Salamanca, M., and Jara, B.: Distribución y acumulación de plomo (Pb y ²¹⁰Pb) en 578 sedimentos de los fiordos de la XI región, Chile, Revista ciencia y tecnología del 579 mar, 26 (2), 61-71, 2003.
- Scasso, R.A., and Limarino, C.O.: Petrología y diagénesis de rocas clásticas, Asociación Argentina de Sedimentología, Publicación Especial Nro: 1, 257, 1997.
- Schmidt, G.A., Bigg, G. R. and Rohling., E. J.: Global Seawater Oxygen-18 Database, https://data.giss.nasa.gov/o18data/, 1999.
- Sen Gupta, B. K. and Aharon, P.: Benthic foraminifera of bathyal hydrocarbon vents of the Gulf of Mexico: Initial report on communities and stable isotopes. Geo-Mar. Lett.,14, 88–96, 1994.
- Sharp, Z.: Principles of Stable isotope Geochemistry, Prentice Hall, New York, 360 pp., 2007.
- Sibson, R. H.: Interactions between temperature and pore-fluid pressure during earthquake faulting and a mechanism for partial or total stress relief. Nature Physical Science, 243(126), 66-68, 1973.
- Silva, N., Rojas, N., and Fedele, A.: Water masses in the Humboldt Current System:
 Properties, distribution, and the nitrate deficit as a chemical water mass tracer for
 Equatorial Subsurface Water off Chile, Deep Sea Research Part II: Topical Studies
 in Oceanography, 56(16), 1004-1020, doi.org/10.1016/j.dsr2.2008.12.013, 2009.
- Sloan Jr, E. D.: Clathrate Hydrates of Natural Gases, revised and expanded, Crc Press, 1998.
- Thatcher, K. E., Westbrook, G. K., Sarkar, S., and Minshull, T. A.: Methane release from warming-induced hydrate dissociation in the West Svalbard continental margin:
 Timing, rates, and geological controls, Journal of Geophysical Research: Solid Earth, 118(1), 22-38, 2013.
- Tinivella, U., Accaino, F., and Della Vedova, B.: Gas hydrates and active mud volcanism on the South Shetland continental margin, Antarctic Peninsula, Geo-Mar Lett, doi: s00367-007-0093-z, 2007.

- Tinivella, U., and Giustiniani, M.: Variations in BSR depth due to gas hydrate stability 614
- versus pore pressure, Global and Planetary Change, 100, 119-128, doi: 615
- 616 10.1016/j.gloplacha.2012.10.012, 2013.

- Tomaru, H., Torres Marta, E., Matsumoto, R., and Borowski Walter, S.: Effect of 618
- 619 massive gas hydrate formation on the water isotopic fractionation of the gas hydrate
- system at Hydrate Ridge, Cascadia margin, offshore Oregon, Geochemistry, 620
- Geophysics, Geosystems, 7, doi: 10.1029/2005GC001207, 2006. 621

622

- Torres, M. E., Mix, A. C., Kinports, K., Haley, B., Klinkhammer, G. P., McManus, J. 623
- and de Angelis. M. A.: Is methane venting at the seafloor recorded by δ 13 C of 624
- benthic foraminifera shells? Paleoceanography, 18, 1062, 2003. 625

626

- Van Rensbergen, P., De Batist, M., Klerkx, J., Hus, R., Poort, J., Vanneste, M., and 627
- Krinitsky. P.: Sublacustrine mud volcanoes and methane seeps caused by 628 629
 - dissociation of gas hydrates in Lake Baikal, Geology, 30(7), 631-634, 2002.

630

- Vargas-Cordero, I., Tinivella, U., Accaino, F., Loreto, M. F., Fanucci, F.: Thermal 631
- state and concentration of gas hydrate and free gas of Coyhaigue, Chilean Margin 632
- (44° 30′ S), Marine and Petroleum Geology, 27(5), 1148-1156, 2010. 633

634

- 635 Vargas-Cordero, I., Tinivella, U., Accaino, F., Loreto, M. F., Fanucci, F., and
- Reichert, C.: Analyses of bottom simulating reflections offshore Arauco and 636
- Coyhaigue (Chile), Geo-Marine Letters, 30(3-4), 271-281, doi: 10.1007/s00367-009-637
- 638 0171-5, 2010a.

639

- Vargas-Cordero, I., Tinivella, U., and Accaino, F.: Basal and Frontal Accretion 640
- 641 Processes versus BSR Characteristics along the Chilean Margin, Journal of
- Geological Research, Article ID 846101, 10, doi: 10.1155/2011/846101, 2011. 642

643

- 644 Vargas Cordero, I., Tinivella, U., Villar Muñoz, L., and Giustiniani, M.: Gas hydrate
- 645 and free gas estimation from seismic analysis offshore Chiloé island (Chile), Andean
- Geology, 43(3), 263-274, doi: 10.5027/andgeoV43n3-a02, 2016. 646

647

- Vargas-Cordero, I., Tinivella, U., and Villar-Muñoz, L.: Gas Hydrate and Free Gas 648
- Concentrations in Two Sites inside the Chilean Margin (Itata and Valdivia Offshores), 649
- Energies, 10(12), 2154-2165, doi: 10.3390/en10122154, 2017. 650

651

- Villar-Muñoz, L., Behrmann, J. H., Diaz-Naveas, J., Klaeschen, D., and Karstens, J.: 652
- Heat flow in the southern Chile forearc controlled by large-scale tectonic processes, 653
- 654 Geo-Marine Letters, 34(2-3), 185-198, doi: 10.1007/s00367-013-0353-z, 2014.

655

- Villar-Muñoz, L., Bento, J. P., Klaeschen, D., Tinivella, U., Vargas-Cordero, I., 656
- Behrmann, J. H.: A first estimation of gas hydrates offshore Patagonia (Chile). 657
- Marine and Petroleum Geology, 96, doi: 10.1016/j.marpetgeo.2018.06.002, 2018. 658

- Villar-Muñoz, L.; Vargas-Cordero, I.; Bento, J.P.; Tinivella, U..; Fernandoy, F.;
- 661 Giustiniani, M..; Behrmann, J.H.; Calderon-Diaz, S. Gas Hydrate Estimate in an Area
- of Deformation and High Heat Flow at the Chile Triple Junction. Geosciences, 9 (28),
- doi: 10.3390/geosciences9010028, 2019.

- Vieytes, H., Arcos, R. and González. A.: Interpretación en la exploración en la Cuenca de Arauco: Sector Continental, Informe inédito Enap-Santiago, Santiago.
- 667 Chile, 1993.

668

- Wessel, P., Smith, W. H. F., Scharroo, R., Luis, J. F., and Wobbe, F.: Generic
- Mapping Tools: Improved version released, EOS Trans. AGU, 94, 409-410, 2013.

671

- Westbrook, G. K., Thatcher, K. E., Rohling, E. J., Piotrowski, A. M., Pälike, H.,
- Osborne, A. H., and Hühnerbach, V.: Escape of methane gas from the seabed along
- the West Spitsbergen continental margin, Geophysical Research Letters, 36(15),
- 675 2009.

676

- White, W.F., Santamaria, J.C., Cortes, D.D., Dugan, B., Espinoza, D.N., Germaine,
- J., Jang, J., Jung, J.W., Kneafsey, T.J., Shiin, H., Soga, K., inters, W.J., and Yun,
- 679 T.-S.: Physical properties of hydrate-bearing sediments. Rev Geophys., 47,
- 680 RG4003, doi:10.1029/2008RG000279, 2009.

681

- Yin, P., Berne, S., Vagner, P., Loubrieu, B., and Liu, Z. Mud volcanoes at the shelf
- 683 margin of the East China Sea, Marine Geology, 194(3-4), 135-149, 2003.

684

685

686

687

688

689

690

691

692

693

694

695

Figures

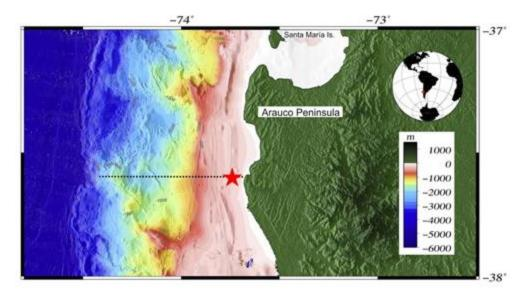


Figure 1: Location map of the studied area. Red star shows core recovery and bathymetric survey. The dashed line shows the bathymetric profile used in Fig. 8.

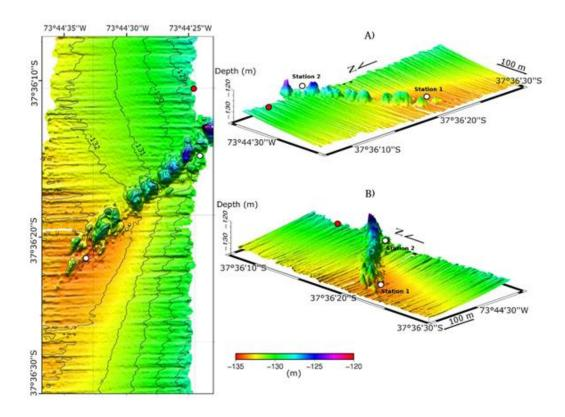


Figure 2: Bathymetric map indicating location core GC-02 (red circle). In A) and B) 3D images with orientation NW and SW respectively. The white circles indicate the position of the two water samples.

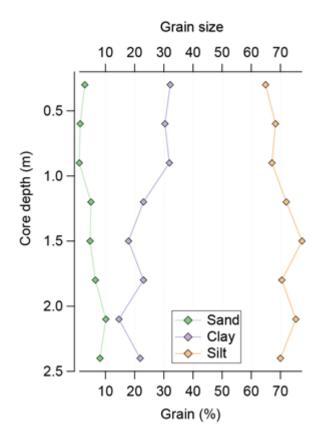


Figure 3: Grain size distribution in marine sediments (core GC02).

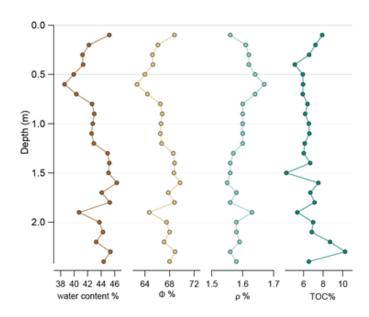


Figure 4: Physical-chemical parameters distribution in marine sediments (core GC02).

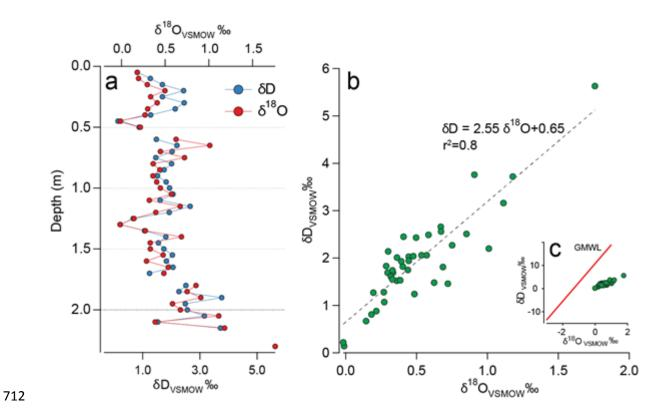


Figure 5. Oxygen (δ^{18} O) and deuterium (δ D) stable water isotope distribution in sediment from: a. Depth profile of the core, b. co-isotope linear regression of pore water samples and c. Co-isotope relationship of pore water samples against the global meteoric water (GMWL).

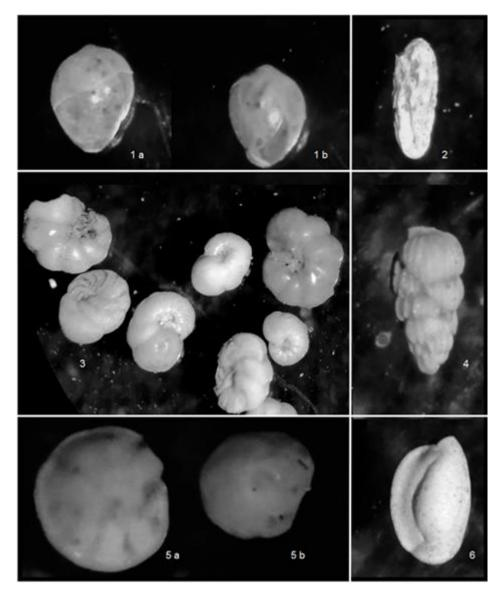


Figure 6: Benthic foraminifera. In (1a) *Globobulimina sp.*, lateral view (10x); (1b) *Globobulimina sp.*, lateral view (10x); (2) *Bolivina plicata.*, lateral view (5x); (3) *Anomalinoides spp.*, lateral view (5x); (4) *Uvigerina peregrina*, lateral view (5x); (5a) *Oridorsalis tener*, lateral view (5x); (5b) *Oridorsalis tener*, lateral view (5x); (6) *Quinqueloculina vulgaris*, lateral view (10x).

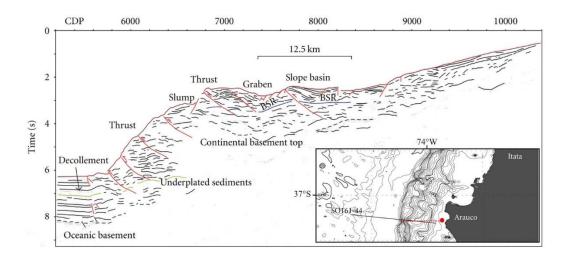


Figure 7: Line drawing section corresponding to the SO161-44 seismic stacking section modified from Fig. 3 in Vargas-Cordero et al. (2011), in which the main geological features and the seismic reflector indicating the transition between gas hydrate and free gas (i.e., the bottom simulating reflector, BSR) are indicated. In the inset, the location map showing static model location reported in Fig. 8 (red dashed line), and mud growing zone (red circle) and the SO161-44 position (black line).

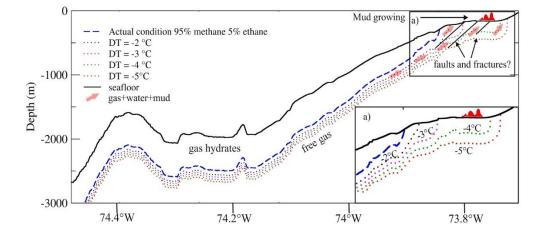


Figure 8: Schematic profile explaining mud growing formation (in red). The profile location is shown in Fig. 1. Dashed lines show theoretical bases of GHSZ by using the geothermal gradient of 30°C/km for several scenarios supposing that the hydrate is formed by a mixture of 95% of methane and 5% of ethane. The blue dashed line indicates the actual theoretical base of the GHSZ. The dotted lines indicate the theoretical base of GHSZ supposing a decrease of the bottom temperature of 2 °C (black dotted line), 3 °C (magenta dotted line), 4 °C (green dotted line) and 5 °C (red dotted line). The black solid line indicates the seafloor. The pink arrows indicate the direction of the fluid/mud outflow. Possible faults and fractures are also reported as black lines.

Depth (m)	W (%)	ф (%)	ρ (g/cm3)	TOC %
0.1	45.2	68.8	1.56	7.9
0.2	42.2	66.1	1.61	7.2
0.3	41.2	65.2	1.62	6.6
0.4	41.3	65.3	1.62	5.1
0.5	39.9	64.0	1.64	5.9
0.6	38.6	62.7	1.67	6.0
0.7	40.3	64.4	1.64	5.9
0.8	42.7	66.5	1.60	6.4
0.9	43.0	66.8	1.60	6.2
1	42.8	66.6	1.60	6.5
1.1	42.6	66.5	1.60	6.6
1.2	42.9	66.7	1.60	6.1
1.3	45.0	68.6	1.57	6.0
1.4	45.2	68.8	1.56	6.7
1.5	45.1	68.7	1.56	4.2
1.6	46.3	69.7	1.55	7.5
1.7	44.1	67.8	1.58	6.7
1.8	45.3	68.8	1.56	7.1
1.9	40.7	64.7	1.63	5.4
2	43.7	67.5	1.58	7.0
2.1	44.3	68.0	1.58	6.8
2.2	43.3	67.1	1.59	8.7
2.3	45.4	68.9	1.56	6.9
2.4	44.4	68.0	1.58	6.5
Average	43.1	66.9	1.59	6.5
Minimum	38.6	62.7	1.55	4.2
Maximum	46.3	69.7	1.67	8.7

 Table 1: Physical-chemical parameter distribution in marine sediments.